

Sloat Blvd. Pedestrian Safety Improvement Project

•Project team

- Project overview
- •Budget
- •Schedule
- •Scope of work
- •Streetscape amenities
- •Future projects



PROJECT TEAM AND OVERVIEW

PROJECT TEAM:

- DPW
- SFMTA
- CALTRANS

Location:

Sloat Blvd. at 3 intersections:

- Forest View Drive / Vale Avenue
- Everglade Drive / Costanso Way
- 23rd Avenue



Sloat Blvd. and Forest View Drive: view to the west

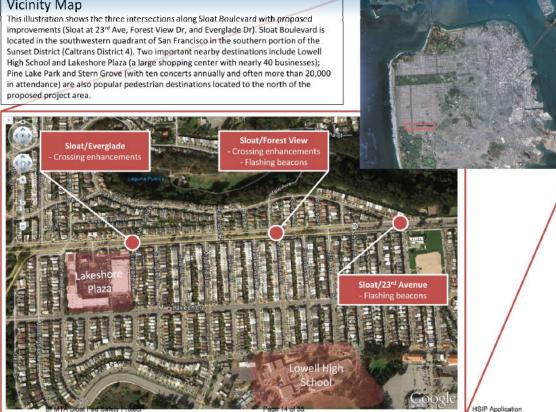
Background:

- Sloat Blvd is a state highway (CA 35) and therefore under Caltrans jurisdiction
- Community has voiced long running concerns over pedestrian safety
- City asked for Caltrans assistance in developing plans to improve safety in this area
- DPW & MTA worked together to secure the grant funding in 2012 for the current project



PROJECT OVERVIEW

Vicinity Map



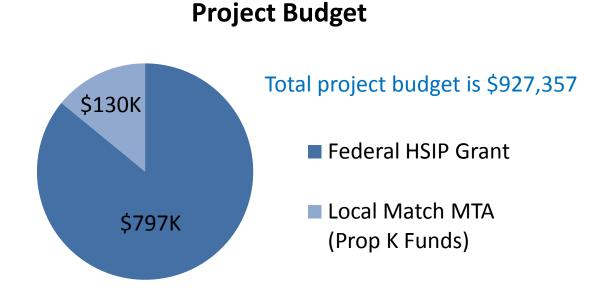
23rdAvenue: curb ramps, crosswalks, pedestrian beacon

Forest View Drive: bulb-outs, median extension, curb ramps, crosswalks, pedestrian beacon Everglade Drive: bulb-outs, median improvements, curb ramps, crosswalks



PROJECT BUDGET

Department of Public Works



Highway Safety Improvement Program (HSIP) grant

- DPW and MTA worked to secure the HSIP grant in July 2012
- Project scope and location of improvements is based on collision history
- City has accelerated schedule to deliver improvements sooner



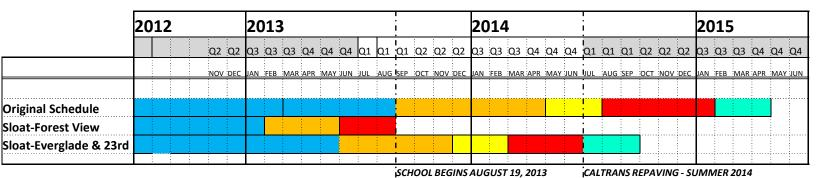
PROJECT SCHEDULE

Project schedule for Phase One (Sloat/Forest View): • Construction: June 24 to end of August 2013

Project Schedule for Phase Two (Sloat/Everglade & 23rd):

- City will meet with the community this summer
- Construction: by summer 2014

Planning & Environmental Review	
Design	
Bid & Award	
Construction	
Close Out	







Scope of Work at Sloat & Forest View

Goal:

Make crossing Sloat Boulevard at Forest View Drive safer for pedestrians

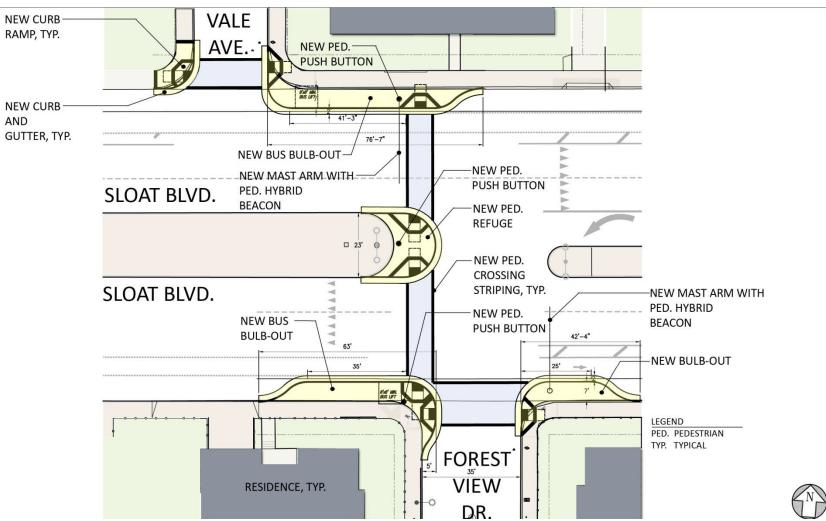
Improvements:

- Install a new mast-arm traffic signal that will be activated by pedestrians
- Extend the median to provide an improved pedestrian refuge area
- Add bulb-outs to three corners to shorten the distance to cross Sloat Blvd.
- Install pedestrian countdown signals
- Construct ADA-compliant curb ramps at the intersection
- Install high-visibility crosswalks to better alert drivers
- Add streetlights





Plan View: Forest View Drive / Vale Avenue





STREETSCAPE AMENITIES





Bus bulb-out



STREETSCAPE AMENITIES

Continental crosswalk









STREETSCAPE AMENITIES

Pedestrian activated hybrid beacon: HAWK



Link to video showing how HAWK beacon works: http://www.youtube.com/watch?v=ImgJKQxaZ20





FUTURE PROJECTS

Future Caltrans repaving project (2014):

- Caltrans will repave Sloat Blvd from 19th to Skyline Blvd in summer 2014
- Pedestrian safety improvements will be installed prior to repaving
- DPW staff is working with Caltrans staff to coordinate the project schedule

Future safety Improvements:

• DPW intends to work with MTA to continue to apply for safety improvements grants during future grant cycles to address additional improvements along the Sloat Blvd. corridor



Department of Public Works



Questions and Additional Comments

Department of Public Works

Project website: <u>http://sfdpw.org/index.aspx?page=1688</u>

Contact info:

Mindy Linetzky, DPW Deputy Communications 415.554.4829 <u>Mindy.Linetzky@sfdpw.org</u>

Meghan Tiernan, DPW Project Manager 415.558.4541 <u>Meghan.Tiernan@sfdpw.org</u>

