

# BLOCK 3 PARK SCHEMATIC DESIGN 100% SUBMITTAL | FEBRUARY 18, 2022



PREPARED FOR: OFFICE OF COMMUNITY INVESTMENT & INFRASTRUCTURE AND SAN FRANCISCO RECREATION AND PARKS PREPARED BY: SAN FRANCISCO PUBLIC WORKS

# **PARK DEVELOPMENT**

**PROJECT TEAM:** 

- PROJECT SPONSOR: OFFICE OF COMMUNITY INVESTMENT & INFRASTRUCTURE (OCII)
  Laura Shifley Project Manager / Associate Planner, Urban Designer
- FUTURE OWNER: SAN FRANCISCO RECREATION AND PARKS
  Monica Scott Project Manager
- DESIGN TEAM: SAN FRANCISCO PUBLIC WORKS Kathleen O'Day - Project Manager Lizzy Hirsch - Project Lead for Design Team Paul De Freitas - Architect

PHASE	DURATION	START
INITIAL PLANNING/PROGRAMMING	10 MONTHS	JAN 2018
PROJECT ON HOLD: NEED TO MAINTAIN BUS TERMINAL IN OPERATION	14 MONTHS	OCT 2018
CONCEPT/SCHEMATIC DESIGN	28 MONTHS	DEC 2019
DESIGN DEVELOPMENT	5 MONTHS	APR 2022
CONSTRUCTION DOCUMENTS	8 MONTHS	FALL 2022
PERMIT/BID/AWARD	4.5 MONTHS	SPRING 2023
ANTICIPATED CONSTRUCTION	24 MONTHS	FALL 2023

### **PROJECT SCHEDULE**



#### -2-

### **COMMUNITY INPUT SCHEDULE**



**MEETING 1: MARCH 2020** 

**INITIAL DESIGN INSPIRATION** 

**MEETING 2: SEPTEMBER 2020** 

**DESIGN ALTERNATIVES** 

**MEETING 3: NOVEMBER, 2020** 

**DESIGN SYNTHESIS** 

**MEETING 4: APRIL, 2021** 

DESIGN UPDATE: PLAYGROUND & STEWARDSHIP

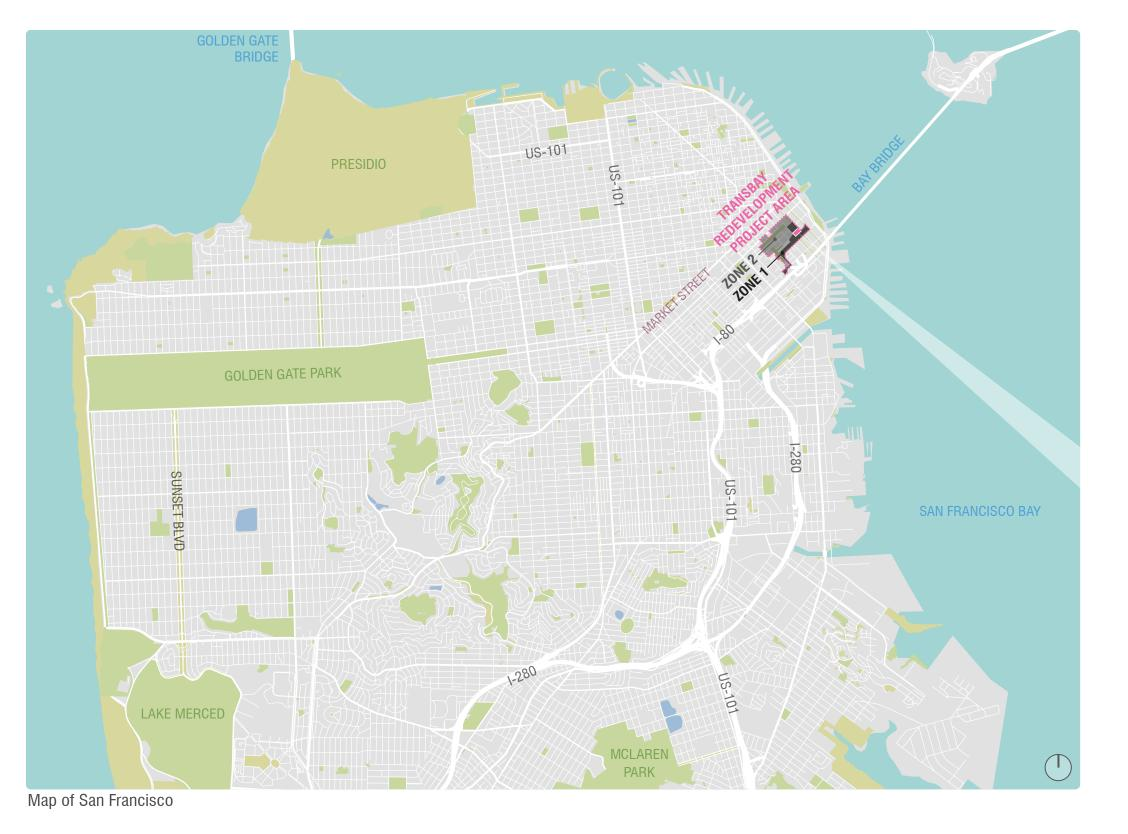
CIVIC DESIGN REVIEW AND PROSAC: SEPT, 2021

OCII CITIZENS ADVISORY COMMITTEES: FEB, 2022

RPD COMMISSION: MAR 2022 OCII COMMISSION: APR 2022



# **FUTURE BLOCK 3 PARK LOCATION**



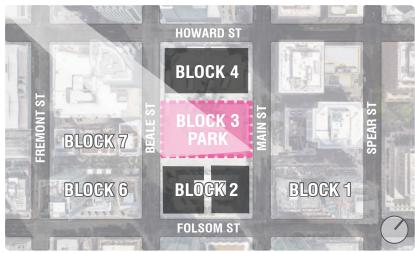


**PROJECT OVERVIEW** 

Zone One (Transbay Downtown Residential) is a mixed-use, high-density residential district envisioned as a livable urban community with prime access to downtown, the waterfront, and well-designed streets, open space, and retail areas.

Zone Two (Transbay C-3). As part of downtown San Francisco, this portion of Transbay is subject to the Planning Code requirements for downtown zoning districts.

\*Note: the name "Block 3 Park"is a placeholder, and the final park name will be determined through a community process.

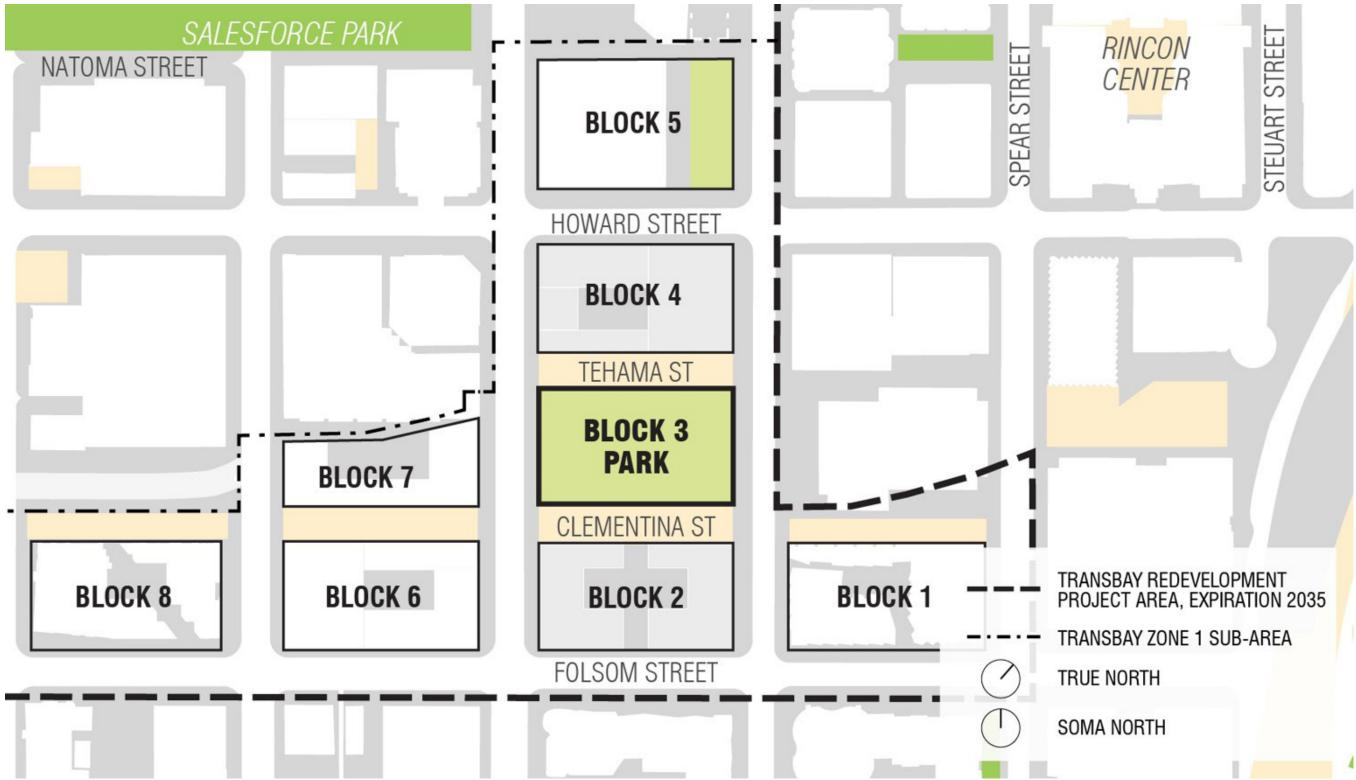


The future Transbay Block 3 Park\*, referred to throughout this document as "the park," is established by The Transbay Project Area Boundary indicated on the map of San Francisco. It is defined by the Transbay Redevelopment Plan ("Redevelopment Plan"), which Zones 1 and 2 support the creation of a new downtown neighborhood.

The Redevelopment Plan enhances the pedestrian experience and linkages within the neighborhood by extending Clementina, Tehama and Natoma Streets and adds a new public park on Block 3, the future Transbay Block 3 Park.

Block 3 Park Located in Zone 1 - Area Enlargement

# **TRANSBAY PARK CONTEXT**





**PROJECT OVERVIEW** 



# **ADJACENT OPEN SPACE**



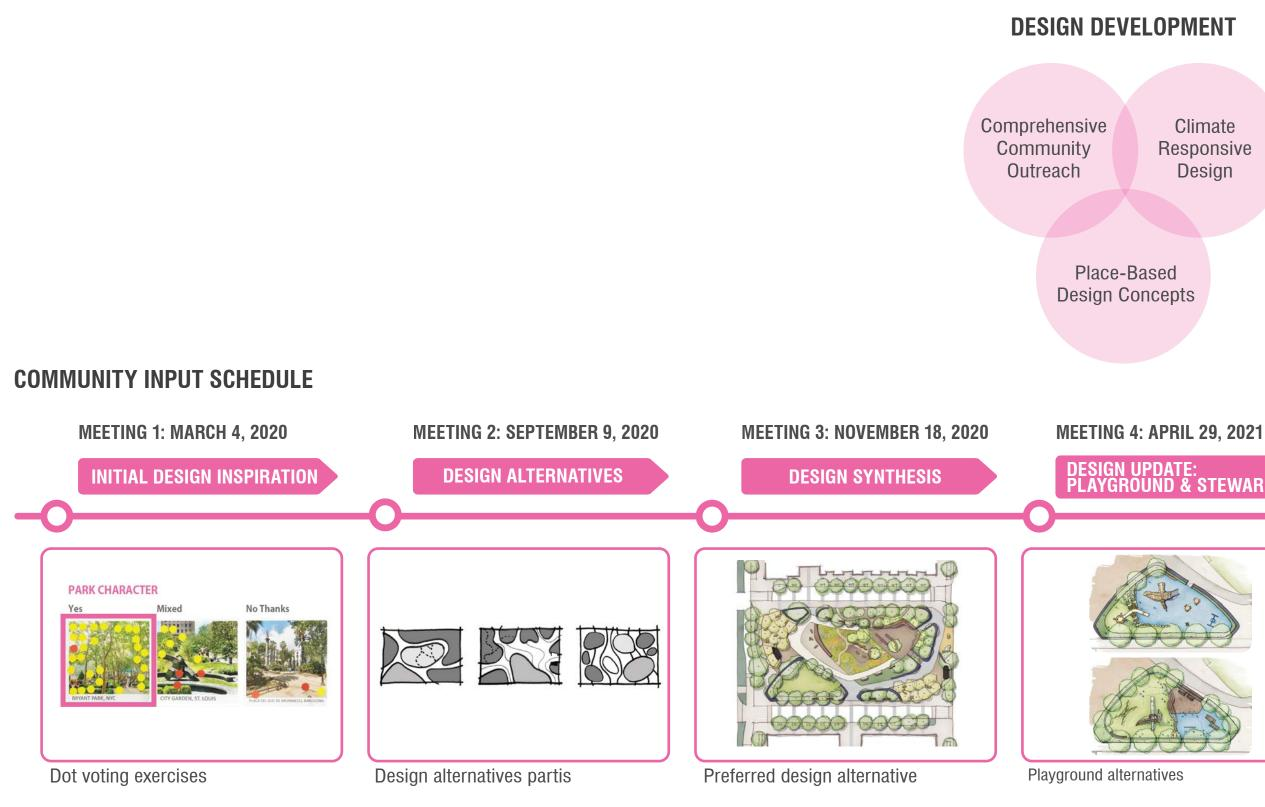




NEIGHBORHOOD CONTEXT



# **PLANNING PROCESS & COMMUNITY ENGAGEMENT**





**PROJECT OVERVIEW** 

Climate Responsive Design

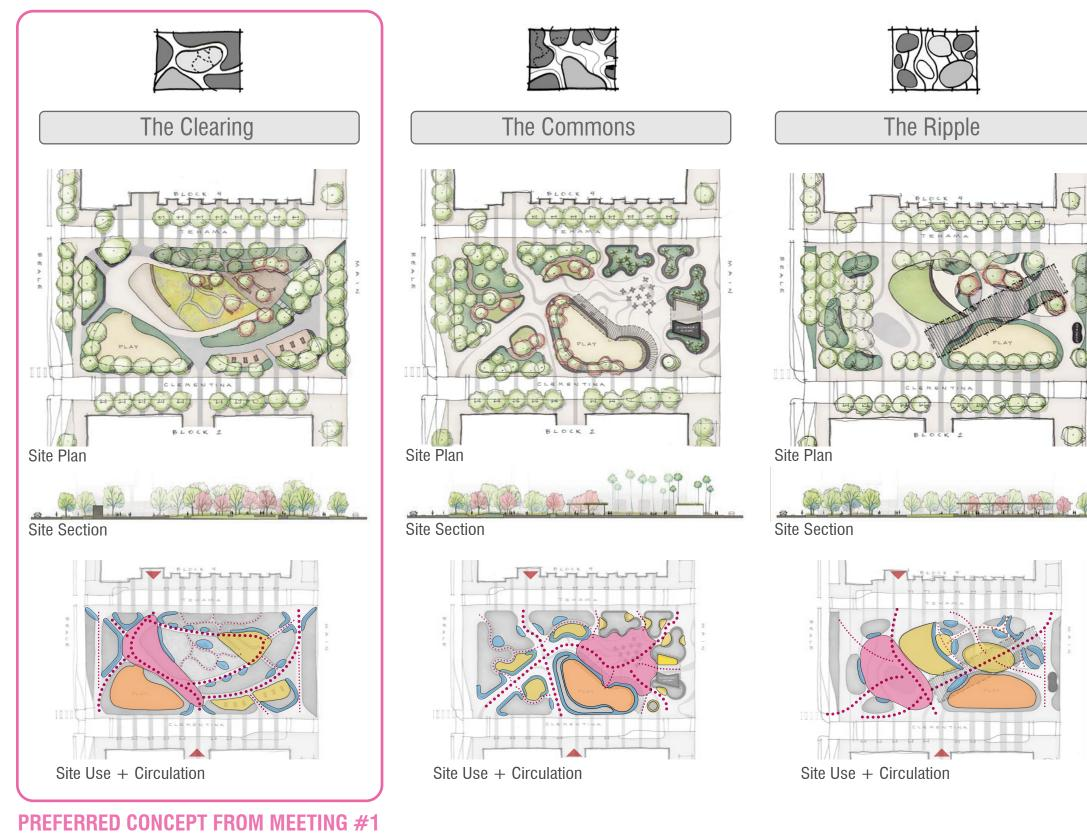
DESIGN UPDATE: PLAYGROUND & STEWARDSHIP

**CIVIC DESIGN REVIEW OCII CITIZEN ADVISORY** COMMITTEE **RPD COMMISSION OCII COMMISION** 





# **DESIGN CONCEPT & ALTERNATIVES** COMMUNITY MEETING #2





PROJECT OVERVIEW

### SITE USE + CIRCULATION LEGEND

- •••• Major Circulation
- •••••• Minor Circulation
  - Flexible Plaza
  - Gathering Spaces
  - Seating
    - Play

# **ILLUSTRATIVE SITE PLAN**



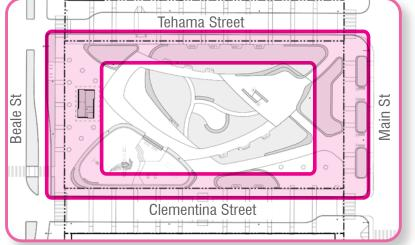


## **PARK EDGES**





SITE DESIGN -21-

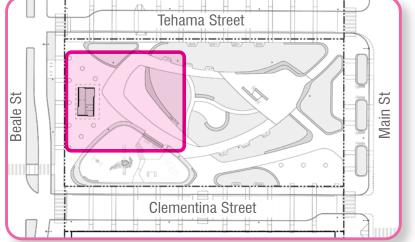


## **FLEXIBLE PLAZA**





SITE DESIGN -22-



# HABITAT MEADOW AREA






SITE DESIGN



## **MAIN DECK**

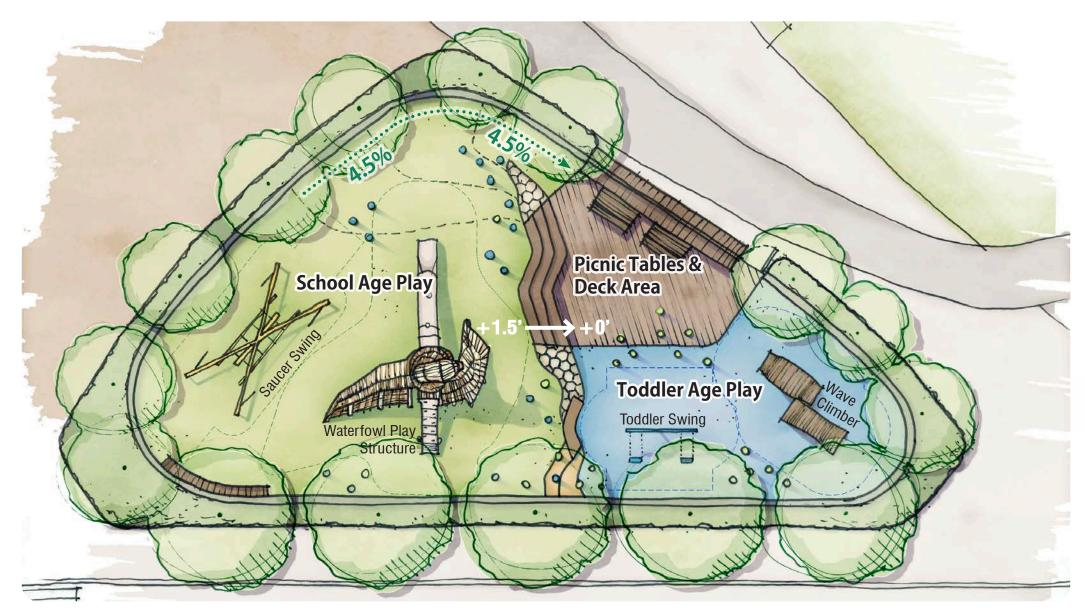





SITE DESIGN



# **PLAYGROUND ENLARGEMENT**







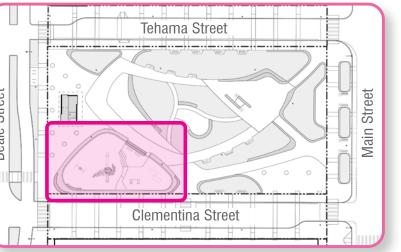




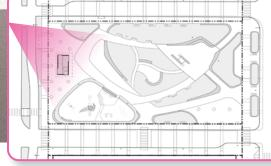


SITE DESIGN













STEWARDSHIP BUILDING - VIEW FROM BEALE

"TRANSBAY PARK" TEXT IS A PLACEHOLDER, AND THE FINAL PARK NAME WILL BE DETERMINED THROUGH A COMMUNITY PROCESS.







STEWARDSHIP BUILDING - VIEW FROM PARK INTERIOR





ILLUSTRATIVE RENDERING - DECK VIEW







ILLUSTRATIVE RENDERING - BEALE/TEHAMA CORNER ENTRANCE VIEW LOOKING SOUTHEAST





ILLUSTRATIVE RENDERING - BIRD'S EYE VIEW LOOKING NORTHEAST TOWARDS MAIN ST







# HOW **BIG** IS BLOCK 3 PARK?

Block 3 Park

<0.9 Acre

### Union Square - Downtown

2.6 Acres








#### Huntington Park - Nob Hill

1.3 Acres







PROJECT OVERVIEW

#### South Park - South Beach

1.1 Acres



