

San Francisco Public Works General – Director's Office 49 South Van Ness Ave., Suite 1600 San Francisco, CA 94103 (628) 271-3160 www.SFPublicWorks.org

#### Public Works Order No: 210162

EXTENDING PROHIBITIONS ON VENDING WITHIN A 300-FOOT RADIUS OF THE MISSION STREET CORRIDOR (MISSION STREET BETWEEN 14TH AND CESAR CHAVEZ STREETS), BETWEEN THE HOURS OF 8 AM AND 5 AM, SUNDAY THROUGH SATURDAY, FOR ONE-HUNDRED EIGHTY (180) DAYS FROM THE EFFECTIVE DATE OF THIS ORDER, DUE TO OBJECTIVE HEALTH, SAFETY, AND WELFARE CONCERNS.

WHEREAS, The City and County of San Francisco ("City") strives to ensure that public transit facilities and City sidewalks remain safe and accessible for pedestrians and transit users as may be required by the Americans with Disabilities Act and state and local disability rights and accessibility laws, regulations, and codes, as well as the Public Works Code; and

WHEREAS, Unless otherwise defined herein, the defined terms used in this Order have the meanings set forth in the Public Works Code or the Regulations; and

WHEREAS, Public Works Code Section 5.9-2 defines to "Vend" as "[t]o sell, offer for sale, expose or display for sale, solicit offers to purchase, or barter Food or Merchandise" and Vending includes "offering free samples of Food or Merchandise that are also for sale, or negotiating fees for Food or Merchandise"; and

WHEREAS, Pursuant to Government Code Section 51083(c), Public Works Code Section 5.9-8(a)(2), and Section II.A.6 of the Guidelines for the Issuance of Permits, and for Inspection and Enforcement of Street Vendors Operating Within the Public Rights-of-Way, effective July 1, 2022 (as amended the "Regulations"), the Department of Public Works ("Department") is authorized to restrict locations on which Vending is allowed on the basis of objective public health, safety, and welfare concerns; and

WHEREAS, According to the Regulations, Vendors are required to operate in accordance with "Good Neighbor Policies"; to bear individual responsibility for "any garbage, detritus, or debris that directly results from their Vending activity"; to "contain noise and odors within the immediate area of the Vendor so as not to cause a nuisance to neighbors"; to "urge patrons to not litter and to maintain the safety, cleanliness, quiet, peace, and orderliness of the area"; and to provide for "proper and adequate storage and disposal of garbage, detritus, and debris"; and

WHEREAS, Since before October 2022, the Mission Police Station has routinely received community complaints about illegal Vending, including Vending without proper permits and Vending stolen goods, and other associated criminal and nuisance activities along Mission Street between 14th and Cesar Chavez Streets (the "Mission Street Corridor"), which pose objective health, safety, and welfare concerns to residents, visitors, and permitted Vendors within the Mission District; and WHEREAS, Illegal Vending, and concerns that illegal Vending has caused the street conditions of the Mission Street Corridor to be "worse than ever," are common topics of discussion at community meetings, and the community members who attend these meetings routinely call for and support greater police action to make the Mission Street Corridor safer and more accessible for pedestrians; and

WHEREAS, In response to a substantial volume of complaints and calls for service received by the Police Department and the 311 Customer Service Center between October 2022 and October 2023, on November 27, 2023, the Department of Public Works issued Public Works Order No: 208803, prohibiting vending within a 300foot radius of the Mission Street corridor (Mission Street between 14th and Cesar Chavez Streets), between the hours of 8 am and 5 am, Sunday through Saturday, for a ninety-day period due to objective health, safety, and welfare concerns referenced in Public Works Order No: 208803; and

WHEREAS, Prior to the issuance of Public Works Order No: 208803, within the Mission Police Station service area, the intersection of 24th and Mission Street and the intersection of 16th Street and Mission Street ranked as the sites with the highest and second highest number of calls for service, respectively, apart from the Mission Police Station itself; and

WHEREAS, Prior to the issuance of Public Works Order No: 208803, Mission Police Station experienced elevated numbers of calls for service associated with the Mission Street Corridor that were attributed in part to illegal purchasing and Vending (or "fencing") of stolen property, particularly around the intersections of 24th and Mission Streets and 16th and Mission Streets, near the BART plazas; and

WHEREAS, Illegal vending activity along the Mission Street Corridor, particularly the BART plazas on Mission Street at 24th and 16th Streets, is associated with the sale of suspected stolen property, and Police officers have observed that incidents of the sale of suspected stolen property on or about the Mission Street Corridor increase in the absence of Public Works street inspectors; and

WHEREAS, There have been arrests along the Mission Street Corridor for stolen property offenses where the property stolen from businesses in other parts of the City, including Walgreens and CVS, has been brought to the Mission Street Corridor for fencing as part of organized retail theft operations; and

WHEREAS, Within the last 12 months, the Police Department's investigatory units have conducted numerous anti-fencing operations that have resulted in the recovery and seizure of large amounts of stolen property, often valued in the tens of thousands of dollars per seizure; and

WHEREAS, Allowing vending activities to resume along the Mission Street Corridor would facilitate the high concentration of pedestrians and stationary and mobile Vendors on sidewalks fronting BART plazas, presenting potential public health, safety, and welfare concerns including the obstruction of pedestrian and wheelchair ingress and egress, which would be particularly harmful to persons with disabilities; and

WHEREAS, The 24th Street BART Station and the 16th Street BART Station rank consistently among the ten most utilized stations in the BART system based on rider entries and exits, and as evidenced by numerous 311

complaints between November 2022 and July 2023 (on file with the Department), prior to the issuance of Public Works Order No: 208803, members of the public voiced numerous concerns about Vending activities on sidewalks surrounding and adjacent to the 24th Street BART plazas and the 16th Street BART plazas; and

WHEREAS, Based on these complaints, the City has documented numerous incidents where such activities have obstructed or caused the obstruction of sidewalks, and have caused potential safety hazards, due to the congregation of many persons and/or the placement of merchandise and Vending paraphernalia, hindering the passage of pedestrians, including persons in wheelchairs and persons with strollers; and

WHEREAS, The vending activities have exacerbated the high usage of sidewalks, causing impassable and obstructed sidewalks, and have forced pedestrians to walk in the roadway, blocked access to and from buses, obstructed entrances to stores and restaurants, as documented in photographs on file with the Department; and

WHEREAS, The vending activities have generated loud noises, facilitated the sale of allegedly stolen merchandise, damaged street trees, generated litter, and facilitated abandonment of merchandise on sidewalks; and

WHEREAS, As evidenced by Police incident reports on file with the Department, the sidewalks surrounding and adjacent to the two 24th Street BART plazas have been impacted by illegal activities, such as assault, battery, petty theft, vandalism, drug sales and use, overdoses, alcohol consumption, and theft; and overcrowded sidewalks impede police officers' ability to effectively respond to these safety threats; and

WHEREAS, These illegal activities threaten and negatively affect the health, safety, and welfare of pedestrians, Vendors, BART riders, and City staff, including Public Works staff who have consistently and repeatedly encountered vandalism of City vehicles, threats of physical violence and bodily harm, actual physical violence and bodily harm, battery, verbal insults, and intimidation, and one such incident resulted in the arrest of an unpermitted Vendor who had threatened to kill a City employee who was discharging his duties as a street vending inspector, and the issuance of a protective order from the San Francisco Superior Court, which requires the unpermitted Vendor to stay away from the City employee whom the unpermitted Vendor had threatened; and

WHEREAS, As evidenced by Police incident reports on file with the Department, the sidewalks surrounding and adjacent to the two 16th Street BART plazas have been impacted by illegal activities, such as assault, battery, drug sales and use, overdoses, alcohol consumption, and theft; and overcrowded sidewalks impede police officers' ability to effectively respond to these safety threats; and

WHEREAS, These illegal activities threaten and negatively affect the health, safety, and welfare of pedestrians, scooter riders, Vendors, BART riders, and City staff, including Public Works staff who have consistently and repeatedly encountered vandalism of City vehicles, threats of physical violence and bodily harm, actual physical violence and bodily harm, verbal insults, and intimidation; and

WHEREAS, Prior to the issuance of Public Works Order No: 208803, the high concentration of commingled legal and illegal Vending activities and other illegal activities in the areas around the BART plazas led to unsanitary sidewalk conditions and sidewalk obstructions in violation of the Regulations and the Good Neighbor Policies and the extensive noncompliance with the Vending ordinance, Regulations, and policies had rendered enforcement of such laws, Regulations, and policies infeasible despite the Department's sustained efforts to send street inspectors to such areas, which efforts had been hindered by the limited number of inspectors available to perform street inspections due in part to inspectors' belief that their health, safety, and welfare would be threatened by Vendors; and

WHEREAS, For more than 18 months, the Department has routinely encountered unpermitted Vendors occupying sidewalks and BART property on or about the Mission Street Corridor, and during this time, the Department has pursued vigorous and sustained enforcement of Article 5.9 of the Public Works Code, the Regulations, and the Good Neighbor Policies; and

WHEREAS, Efforts of Vendors to Vend from within or around a transit shelter, or at an uncovered transit stop, objectively diminish the public health, safety, and welfare by reducing the availability of covered seating for transit users within a transit shelter and by obstructing pedestrian ingress and egress from a transit shelter or an uncovered transit stop to a transit vehicle via the sidewalk, thereby forcing pedestrians onto the roadway; and

WHEREAS, The aforementioned conditions that occur contemporaneously with and in proximity to Vending activities pose numerous objective health, safety, and welfare concerns and threaten the health, safety, and welfare of Vendors, pedestrians, wheelchair users, and City staff who are using sidewalks on or about the Mission Street Corridor, and such conditions have required significant law enforcement and civilian staff resources to mitigate and address nuisance and criminal activities that occur alongside of Vending activities, diverting these staff resources from other law enforcement and Public Works functions; and

WHEREAS, The aforementioned Vending, criminal, and nuisance activities have been associated with and have exacerbated the severity of unsanitary sidewalk conditions resulting from the accumulation of food waste, drug paraphernalia, Vendors' discarded boxes and receptacles, and other miscellaneous debris, all in violation of the Regulations and the Good Neighbor Policies; and

WHEREAS, Before the issuance of Public Works Order No: 208803, from September 3, 2023 to November 27, 2023 (0700 hours), 171 police incident reports were filed for incidents within the Mission Street Corridor compared to the filing of 141 police incident reports for incidents within the Mission Street Corridor between the date the Order went into effect and February 20, 2024, marking a 17.5% decrease in criminal incidents, and a 17.8% decrease in serious incidents of crime such as assault, burglary, and robbery when comparing a period of approximately 12 weeks before the Order took effect and a period of approximately 12 weeks after the Order took effect; and

WHEREAS, Before the issuance of Public Works Order No: 208803, from September 3, 2023 to November 27, 2023 (0700 hours), the Police Department reported 87 bookings and citations compared to 57 bookings and citations between the date the Order went into effect and February 20, 2024, marking a 34.4% decrease; and

WHEREAS, In January 2024, the Office of Economic Workforce Development ("OEWD") conducted a survey targeting the storefronts located along Mission Street between 14th and Cesar Chavez Streets as well as 24th Street from Valencia to Capp Streets and 16th Street from Guerrero Street to South Van Ness Avenue, and OEWD asked businesses to describe their perceptions of the safety, cleanliness, and walkability within the Mission Street Corridor; and

WHEREAS, Among the businesses surveyed, 192 businesses responded and 56.2% of businesses surveyed indicated the sentiment that the Mission Street Corridor has become safer; 66.6% of businesses surveyed indicated that a positive change is happening on the Mission Street Corridor; and 73.4% of businesses surveyed indicated they "noticed a significant improvement in walking in or around the BART plazas at 16th or 24th Streets" since December 2023 and the issuance of the Order; and

WHEREAS, Since the issuance of Public Works Order No: 208803, sidewalk conditions have improved significantly with a significant reduction of 311 service orders for the Department of Public Works pertaining to street and sidewalk cleaning services, as evidenced by comparing the number of calls for service within a one-block radius of Mission Street from 14th to Cesar Chavez Streets during the pre-Order period of September 1, 2023 through November 27, 2023 (2,671 service orders) to the number of 311 service orders during the post-Order period of November 27, 2023 through February 21, 2024, during which the Department of Public Works received 2,062 service orders, a decrease of 22.8%; and

WHEREAS, The Department of Public Works continues to enforce Vending restrictions, working in coordination with the Police Department, which has focused on addressing criminal activities sometimes associated with Vending, and the Departments have observed that the restrictions in Order No: 208803 have not eliminated problems in the Mission Street Corridor associated with Vending; and

WHEREAS, Despite the enforcement of Public Works Order No: 208803, Vendors have not ceased Vending in restricted areas entirely, rather Vendors have modified Vending activities and have relocated to the sidewalks in proximity to the Mission Street Corridor and to the BART plazas to facilitate quicker, non-stationary sales aimed at avoiding detection and/or enforcement that enable quick exits from the Mission Street Corridor to evade enforcement activities; and

WHEREAS, The Vending restrictions in Public Works Order No: 208803 have helped reduce the vending and nuisance activity along the Mission Street Corridor such that City staff are able to more feasibly and effectively enforce the Municipal Code and requirements applicable to the public right-of-way; and

WHEREAS, Public Works Order No: 208803 will expire at midnight on February 25, 2024, and based on prior experience with, observations, and data collected concerning sidewalk Vending activities and associated nuisance and criminal activities, the Department has found that the restrictions set forth in Public Works Order No: 208803 should be extended in order to further address the objective health, safety, and welfare concerns identified in this Order; now, therefore be it:

DETERMINED that, for the foregoing reasons, Vending, as defined in Public Works Code Section 5.9-2, shall be prohibited within a 300-foot radius of the exterior boundaries of the Mission Street Corridor, which correspond approximately to the area bounded by the southeast corner of the lot at 1798 Mission Street (Assessor's Block 3532, Lot No. 012), the southwest corner of the lot at 1799 Mission Street (Assessor's Block 3531, Lot No. 022), the northeast corner of the lot at 3401 Cesar Chavez Street (Assessor's Block 6574, Lot No. 039) and the northwest corner of the lot at 3101 Mission Street (Assessor's Block 5501, Lot No. 079) ("Prohibition Area"), between the hours of 8 am and 5 am, Sunday through Saturday, subject to the following conditions:

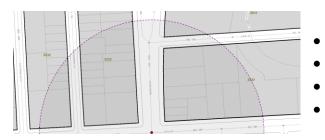
1. Boundaries of Prohibition Area. The Prohibition Area is depicted in Exhibit A to this Order.

2. Effective Date. Following its execution by the Director, this Order shall take effect at 12:01 am on February 25, 2024.

3. Expiration. This Order shall expire at midnight on the date that is one hundred and eighty (180) days from the Effective Date.

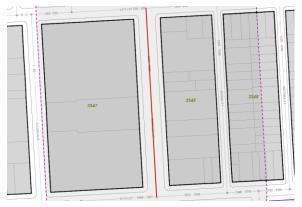
# **Exhibit A – Boundaries of Prohibition Area**

Vending within purple dashed lines is prohibited. 300-foot boundaries are measured from outer edges of public right-of-way along the Mission Street Corridor.



#### 14<sup>th</sup> Street Intersection – Prohibited Streets

- Woodward Street (inside radius only)
- Mission Street (inside radius only)
- Erie Street (inside radius only)
- 14<sup>th</sup> Street (inside radius only)



#### 14<sup>th</sup> Street to 15<sup>th</sup> Street – Prohibited Streets\*

- Julian Ave (east side only)
- Mission Street
- Minna Street

\*Vending also prohibited on 14<sup>th</sup> Street and 15<sup>th</sup> Street between dashed purple lines (see diagram)

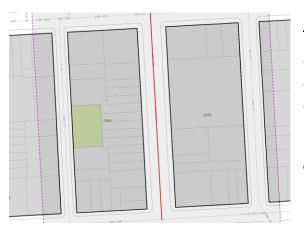


#### <u>15<sup>th</sup> Street to 16<sup>th</sup> Street – Prohibited Streets\*</u>

- Julian Ave (east side only)
- Wiese Street
- Mission Street
- Capp Street\*\*

\*Vending also prohibited on 15<sup>th</sup> Street and 16<sup>th</sup> Street between dashed purple lines (see diagram)

\*\*Vending on east side of Capp Street can be reviewed on a caseby-case basis



### <u>16<sup>th</sup> Street to 17<sup>th</sup> Street – Prohibited Streets\*</u>

- Hoff Street
- Mission Street
- Capp Street

\*Vending also prohibited on 16<sup>th</sup> Street and 17<sup>th</sup> Street between dashed purple lines (see diagram)

	201 Tel	
3579		
	-((A)(A))	

#### <u>17<sup>th</sup> Street to Clarion Aly – Prohibited Streets\*</u>

- Mission Street
- Capp Street\*\*

\*Vending also prohibited on 17<sup>th</sup> Street and Clarion Alley between dashed purple lines (see diagram)

\*\*Vending on east side of Capp Street can be reviewed on a caseby-case basis



#### Clarion Aly to Sycamore St – Prohibited Streets\*

- Mission Street
- Capp Street\*\*


\*Vending also prohibited on Clarion Alley and Sycamore Street between dashed purple lines (see diagram) \*\*Vending on east side of Capp Street can be reviewed on a caseby-case basis



#### Sycamore St to 18<sup>th</sup> Street – Prohibited Streets\*

- San Carlos Street
- Mission Street
- Capp Street\*\*

\*Vending also prohibited on Sycamore Street and 18<sup>th</sup> Street between dashed purple lines (see diagram) \*\*Vending on east side of Capp Street can be reviewed on a caseby-case basis



# 18<sup>th</sup> Street to 19<sup>th</sup> Street – Prohibited Streets\*

- San Carlos Street
- Mission Street
- Capp Street\*\*

\*Vending also prohibited on 18<sup>th</sup> Street and 19<sup>th</sup> Street between dashed purple lines (see diagram)

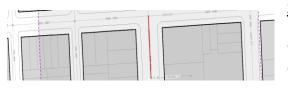
**\*\***Vending on east side of Capp Street can be reviewed on a caseby-case basis



### <u>19<sup>th</sup> Street to 20<sup>th</sup> Street – Prohibited Streets\*</u>

- San Carlos Street
- Mission Street
- Capp Street\*\*

\*Vending also prohibited on 19<sup>th</sup> Street and 20<sup>th</sup> Street between dashed purple lines (see diagram) \*\*Vending on east side of Capp Street can be reviewed on a caseby-case basis



### 20<sup>th</sup> Street to Catherine Ct – Prohibited Streets\*

- •San Carlos Street
- Mission Street
- •Capp Street\*\*

\*Vending also prohibited on 20<sup>th</sup> Street and Catherine Court between dashed purple lines (see diagram) \*\*Vending on east side of Capp Street can be reviewed on a caseby-case basis



### Catherine Ct to 21<sup>st</sup> Street – Prohibited Streets\*

- San Carlos Street
- Mission Street
- Capp Street\*\*


\*Vending also prohibited on Catherine Court and 21<sup>st</sup> Street between dashed purple lines (see diagram) \*\*Vending on east side of Capp Street can be reviewed on a caseby-case basis



#### 21<sup>st</sup> Street to 22<sup>nd</sup> Street – Prohibited Streets\*

- Bartlett Street (east side only)
- Mission Street
- Capp Street\*\*

\*Vending also prohibited on 21<sup>st</sup> Street and 22<sup>nd</sup> Street between dashed purple lines (see diagram) \*\*Vending on east side of Capp Street can be reviewed on a caseby-case basis



# 22<sup>nd</sup> Street to 23<sup>rd</sup> Street – Prohibited Streets\*

- Bartlett Street\*\*
- Mission Street
- Capp Street\*\*

\*Vending also prohibited on 22<sup>nd</sup> Street and 23<sup>rd</sup> Street between dashed purple lines (see diagram) \*\*Vending on west side of Bartlett Street and east side of Capp Street can be reviewed on a case-by-case basis

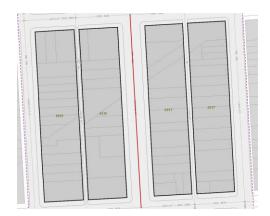


# 23<sup>rd</sup> Street to 24<sup>th</sup> Street – Prohibited Streets\*

- Bartlett Street\*\*
- Osage Alley
- Mission Street
- Capp Street\*\*

\*Vending also prohibited on 23<sup>rd</sup> Street and 24<sup>th</sup> Street between dashed purple lines (see diagram)

\*\*Vending on west side of Bartlett Street and east side of Capp Street can be reviewed on a case-by-case basis



#### 24<sup>th</sup> Street to 25<sup>th</sup> Street – Prohibited Streets\*

- Bartlett Street\*\*
- Osage Alley
- Mission Street
- Lilac Street
- Capp Street\*\*

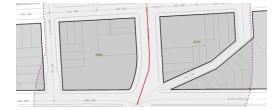
\*Vending also prohibited on 24<sup>th</sup> Street and 25<sup>th</sup> Street between dashed purple lines (see diagram) \*\*Vending on west side of Bartlett Street and east side of Capp Street can be reviewed on a case-by-case basis



#### 25<sup>th</sup> Street to 26<sup>th</sup> Street – Prohibited Streets\*

- Bartlett Street\*\*
- Osage Alley
- Mission Street
- Lilac Street
- Capp Street\*\*

\*Vending also prohibited on 25<sup>th</sup> Street and 26<sup>th</sup> Street between dashed purple lines (see diagram) \*\*Vending on west side of Bartlett Street and east side of Capp Street can be reviewed on a case-by-case basis



### 26<sup>th</sup> Street to Cesar Chavez St – Prohibited Streets\*

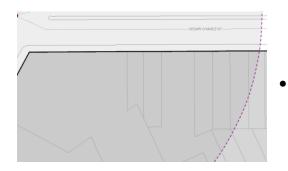
- Bartlett Street\*\*
- Mission Street
- Capp Street\*\*

\*Vending also prohibited on 26<sup>th</sup> Street and Cesar Chavez Street between dashed purple lines (see diagram) \*\*Vending on west side of Bartlett Street and east side of Capp Street can be reviewed on a case-by-case basis



# <u>Cesar Chavez St Intersection (West Side) – Prohibited</u> <u>Streets\*</u>

- Cesar Chavez Street (inside radius only)
- Mission Street (inside radius only)



# <u>Cesar Chavez St Intersection (East Side) – Prohibited</u> <u>Streets\*</u>

Cesar Chavez Street (inside radius only)



Huff, Nicolas<sup>COA758C115B741C...</sup> Bureau Manager Х



Ko, Albert J \_\_\_\_\_281DC30E04CF41A... Deputy Director & City Engineer

DocuSigned by:

Short, Carla Director of Public Works