
# **EARTHQUAKE SAFETY and EMERGENCY RESPONSE (ESER) BOND 1 Neighborhood Fire Stations**



Presented to the Civic Design Review Committee / SFAC January 14, 2013



#### **AGENDA**

**Program Overview** 

Phase 1: Schematic Design Presentation



# **FIRE STATION No. 16**

- Historic Evaluation
- City Planning Status
- SFAC Public Art Program Status
- Project Scope
- Total Project Budget: \$8.4M

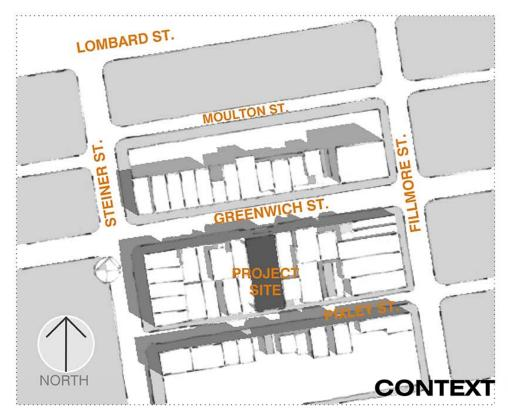


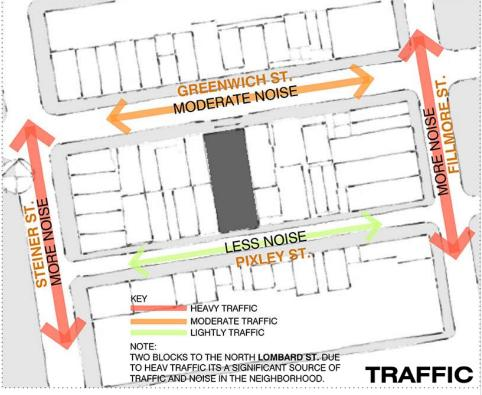















# **SITE CONTEXT:**



**GREENWICH STREET** 



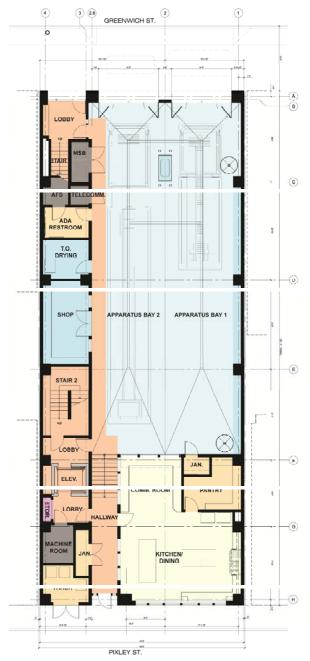
**PIXLEY STREET** 





- First Floor: Apparatus Bay & Support Services, Dining, Kitchen, Elevator Machine Room, Telecom, & Electrical Rooms
- Mezzanine: Storage and Mechanical Room
- Second Floor: Sleeping Quarters, Bedrooms, Bathrooms, Exercise Room, Day Room, Laundry, and Support areas
- **Roof:** Mechanical Equipment and Emergency Generator







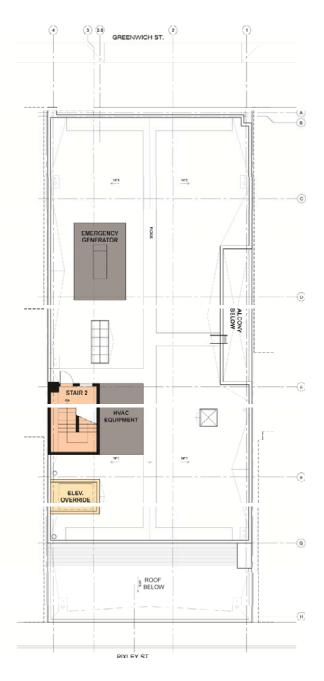


**MEZZANINE PLAN** 







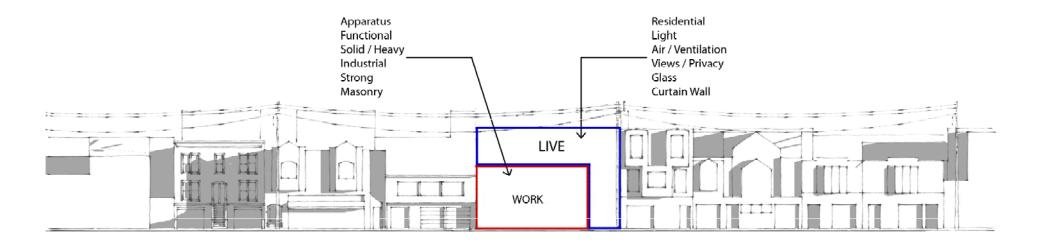


**ROOF PLAN** 



### **DESIGN CONSIDERATIONS:**

- Residential Context / Civic Presence and Scale
- Neighborhood Volume / Massing / Rhythms
- Duality of Firehouse Living / Working and Identity Expression







#### **GREENWICH STREET ELEVATION**





VIEW LOOKING WEST – GREENWICH STREET





VIEW LOOKING EAST – GREENWICH STREET





**GREENWICH STREET ELEVATION** 






**VIEW LOOKING EAST – PIXLEY STREET** 





PIXLEY STREET ELEVATION






**GREENWICH STREET PERSPECTIVE** 



A R C H I T E C T U R E PROGRAM MANAGEMENT S.F. DEPARTMENT OF PUBLIC WORKS

January 14, 2013

- QUESTIONS
- DISCUSSION





EARTHQUAKE SAFETY AND EMERGENCY RESPONSE BOND



**ESER BOND 1 / FIRE STATION No. 16** 

CONCLUSION

January 14, 2013

**17** 



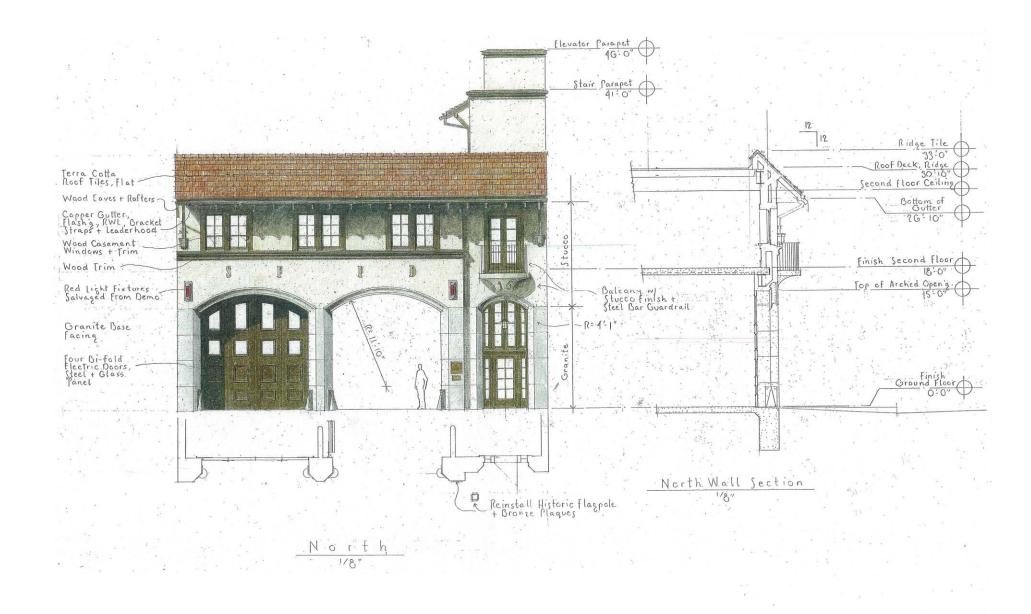






ARCHITECTURE PROGRAM MANAGEMENT

## **ESER BOND 1 / FIRE STATION No. 16**



#### **GREENWICH STREET ELEVATION**



