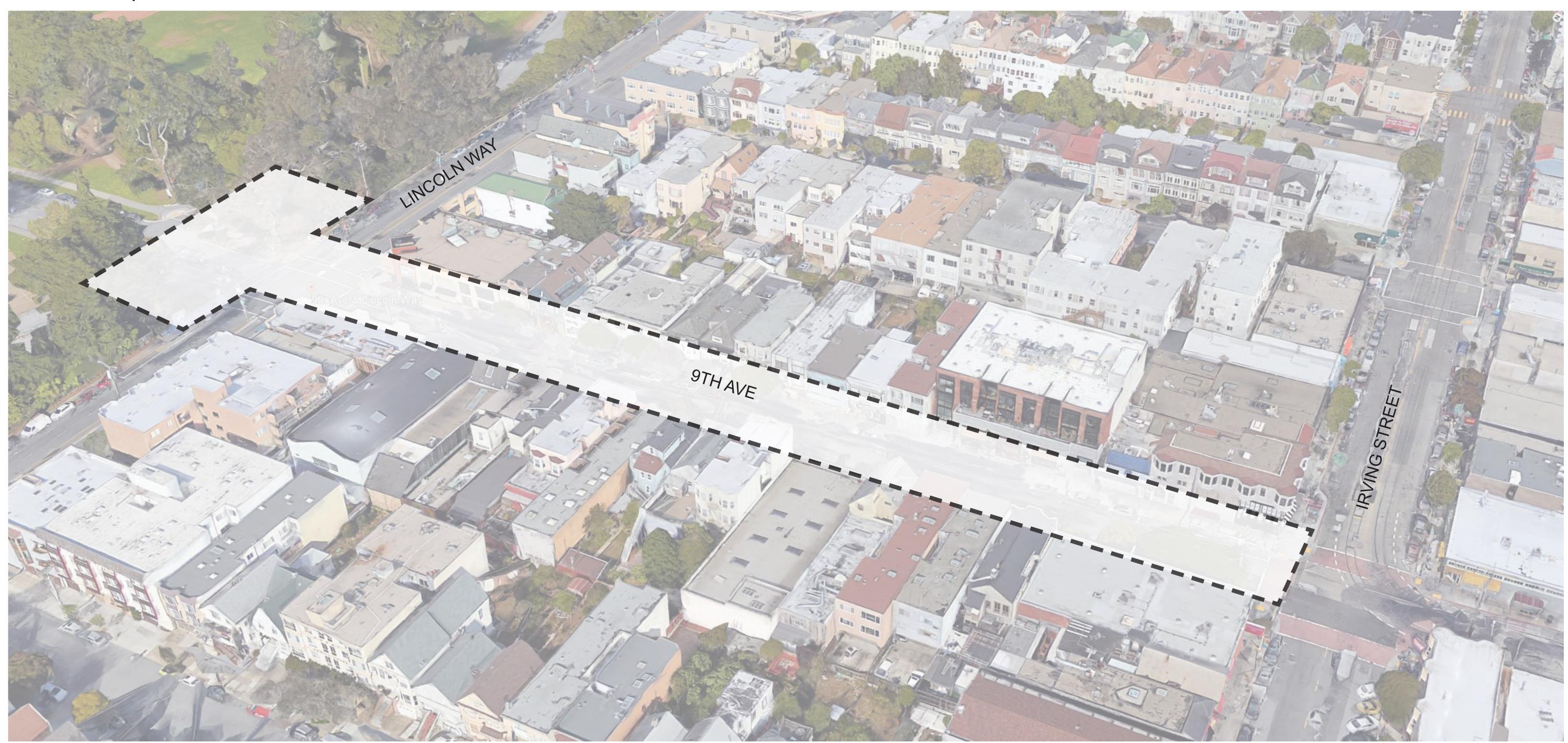
# SAN FRANCISCO RECREATION + PARKS DEPARTMENT GOLDEN GATE PARK-LINCOLN GATEWAY AND 9TH AVE CONNECTION

COMMUNITY MEETING WEDNESDAY, 6.6.2018



### MEETING AGENDA

- -INTRODUCTIONS
- -PROJECT HISTORY & NEXT STEPS
- -PROJECT GOALS & OBJECTIVES
- -SITE CONTEXT
- -GOLDEN GATE PARK 9TH AVENUE ENTRY DESIGN CONCEPTS
- -9TH AVENUE IMPROVEMENTS
- -OPEN DISCUSSION

### PROJECT HISTORY

- -CONCEPTS DEVELOPED BY SF PUBLIC WORKS (SFPW) IN EARLY 2000'S
- -OCTOBER 2016: SFPW + SF RECREATION & PARKS (SFRPD) PROJECT INITIATION MEETING
- -AUGUST 2017: INNER SUNSET STREETSCAPE IMPROVEMENT PROJECT BEGINS CONSTRUCTION
- -MARCH 2018: INITIAL PROJECT DISCUSSION W/ISPN + ISMA + IS NEIGHBORS + SFRPD + SFPW
- -MAY 4, 2018: PRELIMINARY CONCEPT REVIEW W/ SFRPD + SFPW
- -MAY 31, 2018: CONCEPT PRESENTATION TO PARK INSTITUTIONS & 9TH AVENUE MERCHANTS
- -JUNE 6, 2018: COMMUNITY MEETING #1

### NEXT STEPS

- -COMMUNITY INPUT & CONCEPT DEVELOPMENT
- -ENVIRONMENTAL REVIEW
- -DETAILED DESIGN
- -FUND PROCUREMENT
- -CONSTRUCTION




### PROJECT GOALS AND OBJECTIVES


- 1. PRIORITIZE PEDESTRIAN SAFETY AND PROVIDE A WELCOMING ENTRANCE INTO THE PARK
- 2. HELP ORIENT VISITORS TO THE PARK W/ ENTRY SIGNS & IMPROVED WAYFINDING
- 3. ACT AS AN ICONIC ENTRANCE INTO GOLDEN GATE PARK
- 4. HELP ORIENT VISITORS TO INNER SUNSET NEIGHBORHOOD & STRENGTHEN THAT CONNECTION
- 5. A DURABLE & SUSTAINABLE DESIGN

OTHER GOALS?

# SITE CONTEXT



LOCATION MAP - NTS

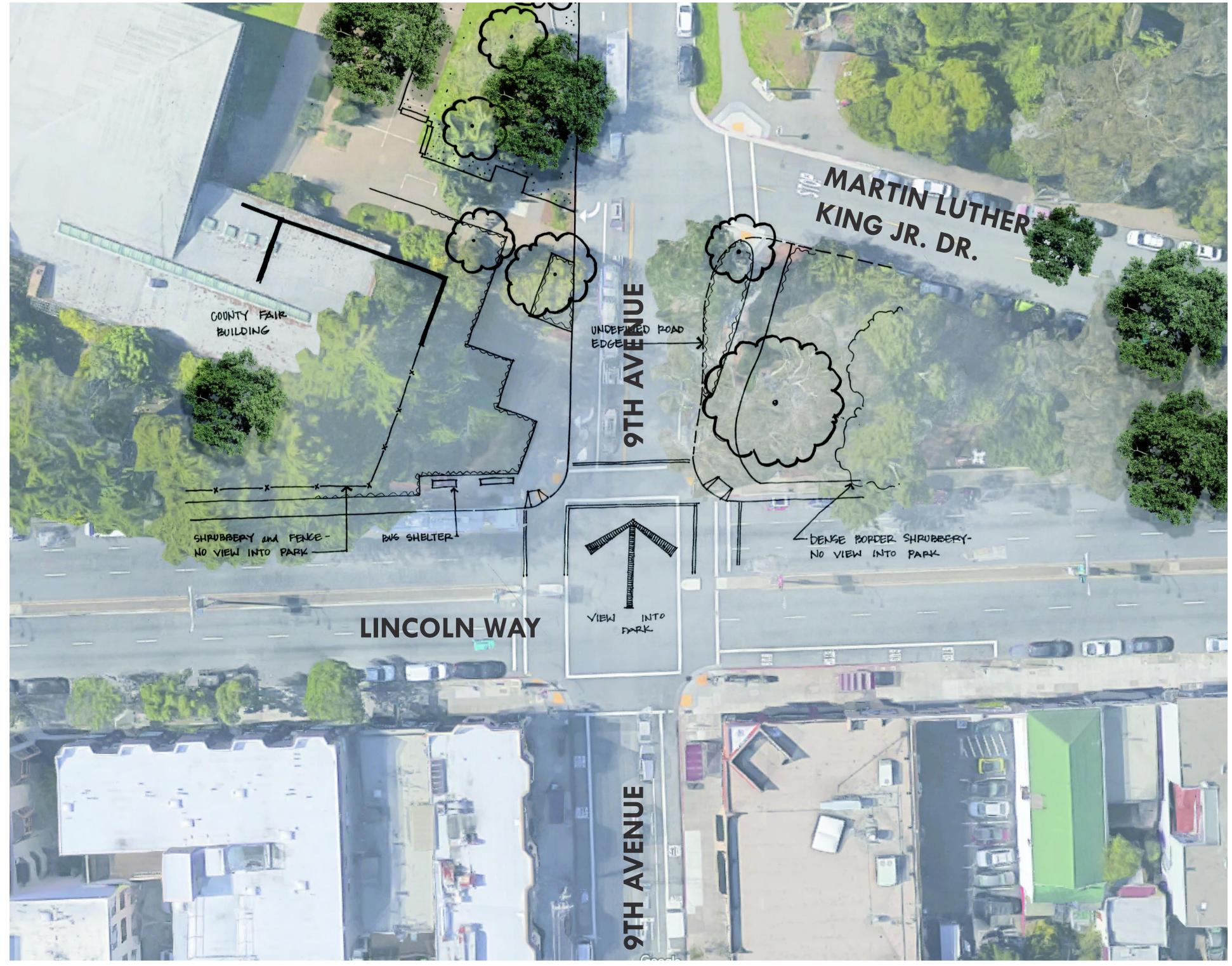


VICINITY MAP - NTS



GGP LINCOLN GATEWAY-9TH AVE PROJECT

## SITE ANALYSIS



#### **IDENTITY**

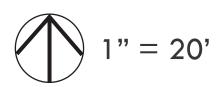
- SOFT, LANDSCAPED ENTRY
- STRYBING ARBORETUM AND COUNTY FAIR BUILDING NEARBY
- MAJOR PEDESTRIAN ENTRY
- PUBLIC TRANSIT STOP

#### CONSTRAINTS

- AWKWARD GRADES
- OVERGROWN PLANT MATERIAL
- **EXISTING UTILITIES**

#### **ISSUES**

- ENTRY PLAZA ON ONE SIDE OF STREET OR TWO
- MOVEMENT OF UTILITIES
- LONG PEDESTRIAN CROSSINGS
- LACK OF ORIENTATION AND EFFECTIVE WAYFINDING
- SOUTH CORNERS TOWARD 9TH ARE CLUTTERED
- LIMITED BUFFER BETWEEN SIDEWALK & ROAD





# EXISTING CONDITIONS

#### WEST SIDE









#### EAST SIDE











# EXISTING ENTRIES AND GATEWAYS




GREAT HIGHWAY 25TH AVENUE 41ST AVENUE










19TH AVE

# GOLDEN GATE PARK 9TH AVENUE ENTRY DESIGN CONCEPTS

## CONCEPT DESIGN INSPIRATION


#### NATURALISTIC



#### CONSTRUCTED



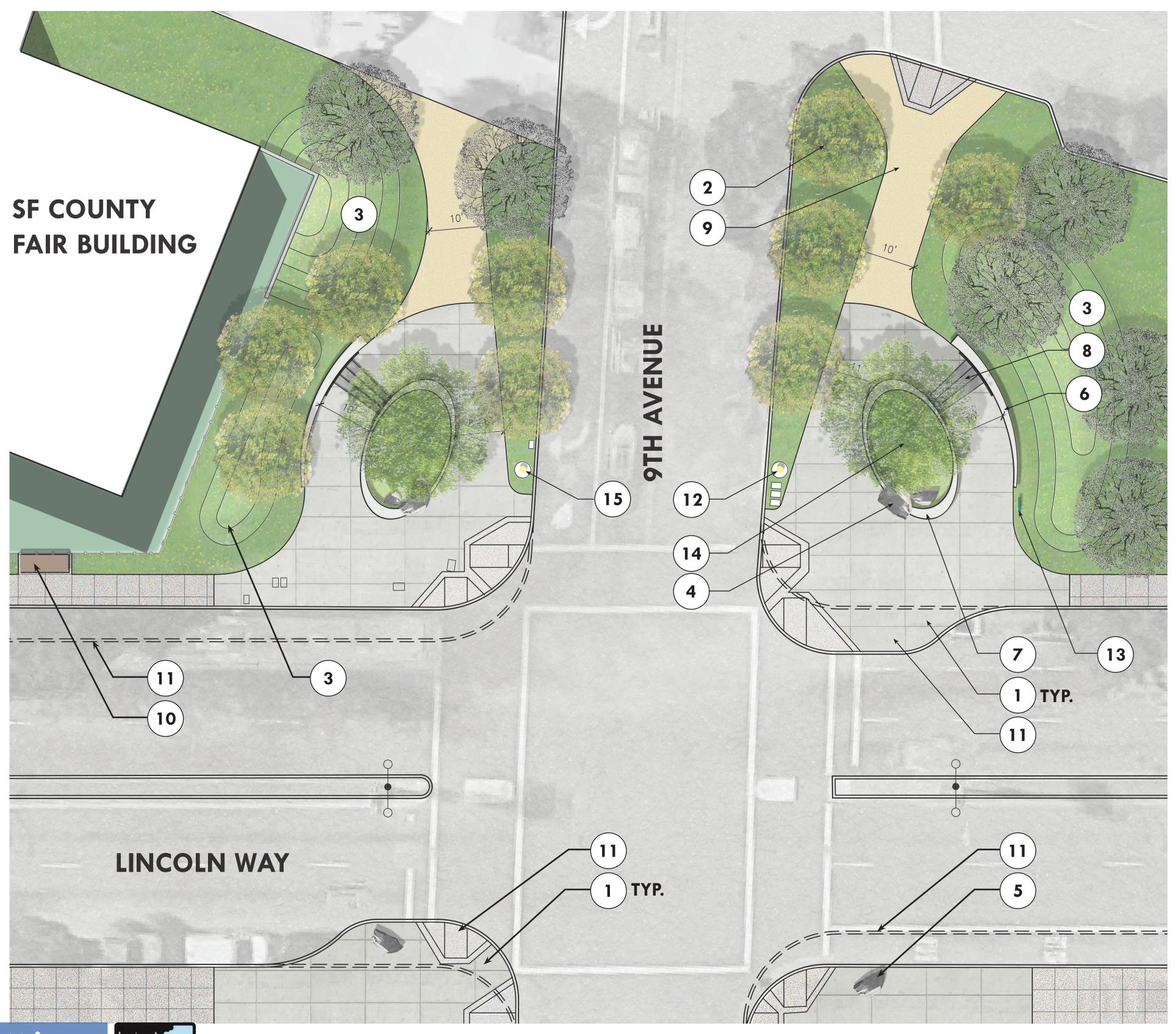
# TRADITIONAL LANDING: DESIGN INSPIRATION





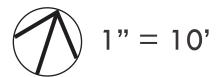


### TRADITIONAL LANDING: CONCEPT PLAN




#### LEGEND

- (1) GRANITE WASH CONCRETE PAVING
- 2 NATIVE GARDEN
- (3) LOW MOUND W NATIVE PLANTING
- (4) ENGRAVED BOULDER W/ "GOLDEN GATE PARK"
- 5 ENGRAVED BOULDER W/ "INNER SUNSET"
- 6 PRECAST CONCRETE WALL
- 7 PRECAST CONCRETE PLANTER WALL
- 8 CONCRETE STEPS
- 9 10' WIDE ASPHALT PATH
- (10) RELOCATED BUS SHELTER
- 11) POTENTIAL SIDEWALK WIDENING
- 12 EXISTING PEDESTRIAN LIGHT
- (13) REUSE EXISTING WAYFINDING MAP
- 14) SPECIMEN OAK TREE
- 15) PEDESTRIAN LIGHT TO MATCH EXISTING



### TRADITIONAL LANDING: DESIGN IMAGERY

#### MATERIALS IMAGERY







ENGRAVED GRANITE COLUMN







PLANTED MOUNDS




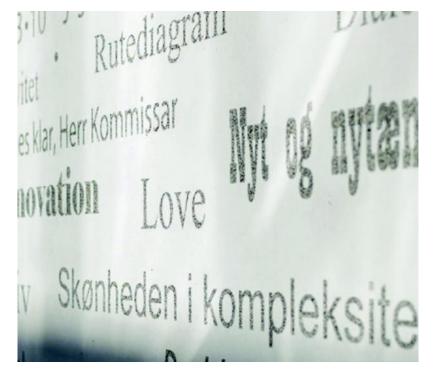


PRECAST CONCRETE WALLS

#### REFERENCE PLAN







PLANTING: NATIVE GARDEN



RIBES SANGUINEUM



CEANOTHUS SP.



QUERCUS AGRIFOLIA





ARCTOSTAPHYLOS UVA-URSI



HEUCHERA ROSADA



MUHLENBERGIA RIGENS




ZAUSCHNERIA CALIFORNICA







# LINEAR LANDING: DESIGN INSPIRATION

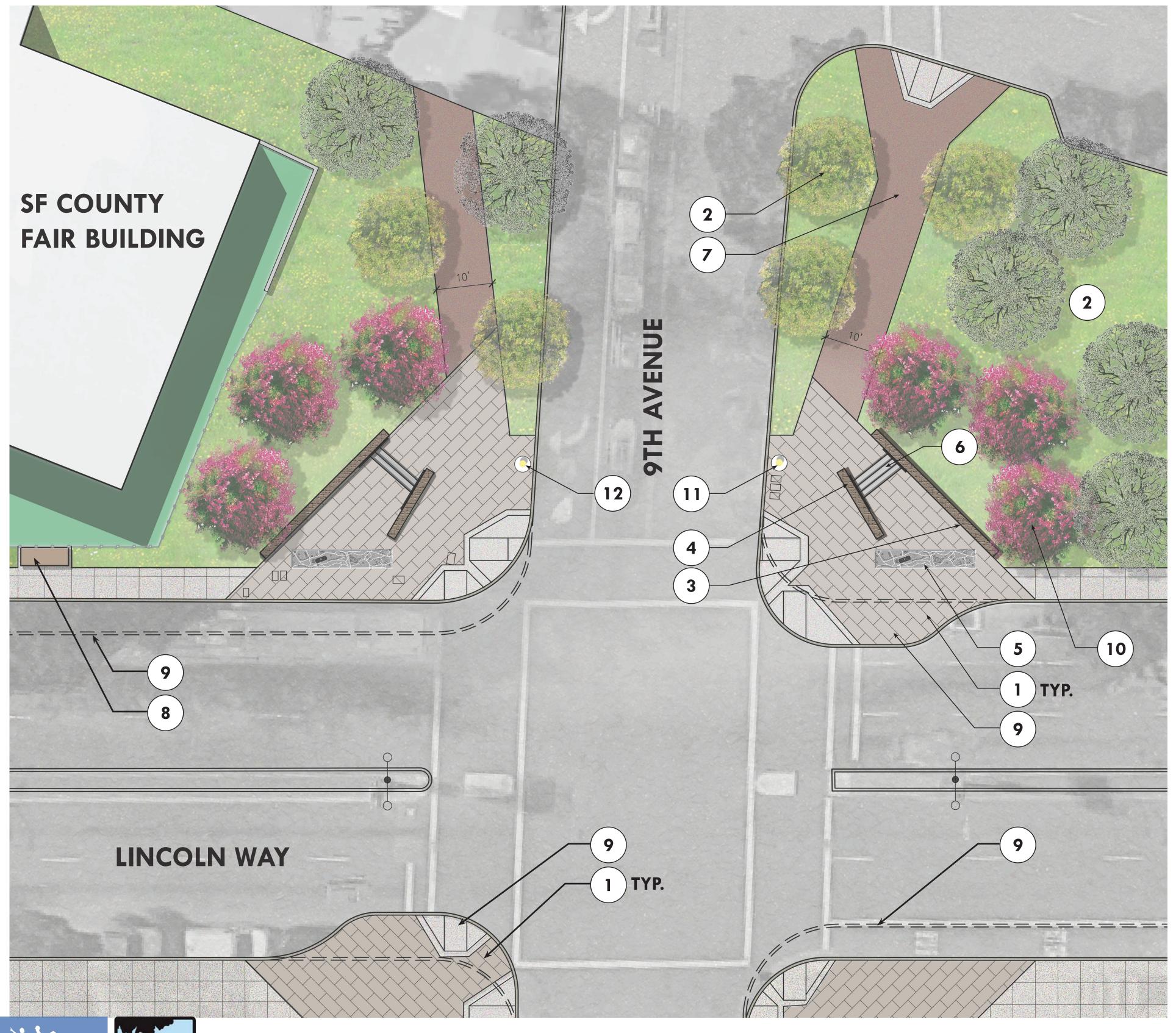






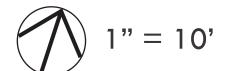


### LINEAR LANDING: CONCEPT PLAN



#### LEGEND

- (1) CONCRETE UNIT PAVERS
- 2 CLIMATE-ADAPTIVE PLANTING
- 3 STACKED STONE WALL W/ COPPER OR COR-TEN STEEL "GOLDEN GATE PARK" SIGNAGE
- (4) LOW STACKED STONE WALL
- (5) GOLDEN GATE PARK MAP ETCHING IN GRANITE SLAB
- 6 GRANITE STEPS
- 7 10' WIDE ASPHALT PATH
- 8 RELOCATED BUS SHELTER
- 9 POTENTIAL SIDEWALK WIDENING
- (10) FLOWERING ENTRY TREES
- (11) EXISTING PEDESTRIAN LIGHT
- 12) PEDESTRIAN LIGHT TO MATCH EXISTING



### LINEAR LANDING: DESIGN IMAGERY

#### MATERIALS IMAGERY





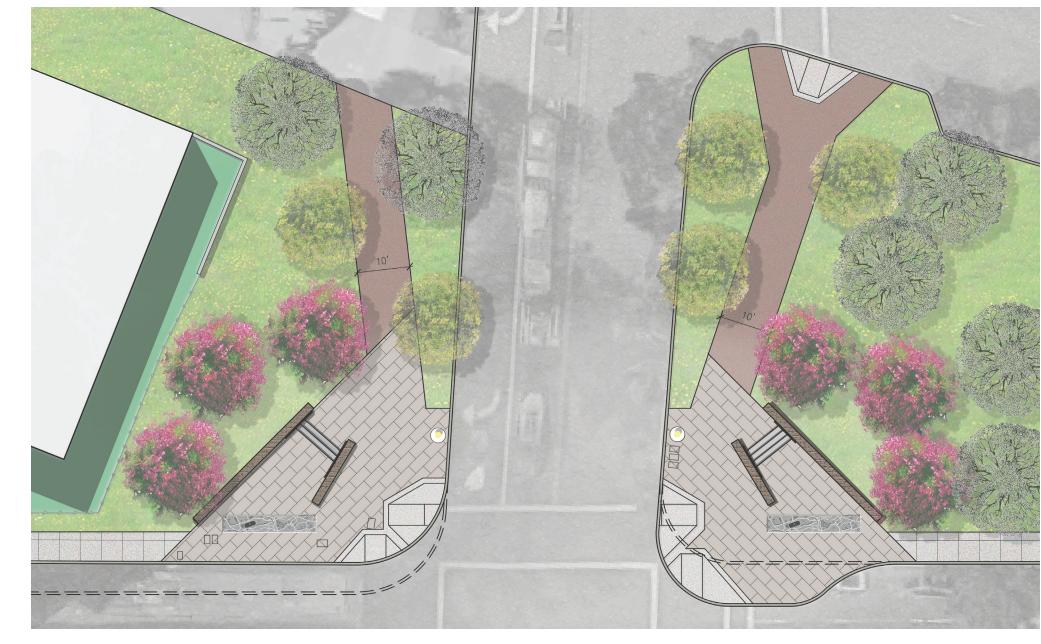








REFERENCE PLAN









ETCHED GRANITE WAYFINDING MAP

#### PLANTING: CLIMATE ADAPTIVE





LEUCADENDRON 'SAFARI SUNSET'



GREVILLEA 'HONEY GEM'



LOROPETALUM SP.



MAGNOLIA SOULANGIANA



PRUNUS YOSHINO



CYATHEA BROWNII







### WAYFINDING

#### EXISTING WAYFINDING FEATURES/MARKERS



#### 9TH AVE GATEWAY WAYFINDING

#### PRECAST CONCRETE WALL WAYFINDING FEATURE







IN GROUND ETCHED GRANITE MAP









# 9TH AVENUE IMPROVEMENTS

# EXISTING CONDITIONS: 9TH AVE TO IRVING STREET













# 9TH AVENUE CONNECTION: PROPOSED BULB OUT



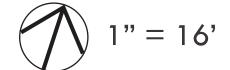
### 9TH AVENUE CONNECTION TO INNER SUNSET: TREATMENT OF SOUTH CORNERS



#### TRADITIONAL LANDING

- GRANITE WASH CONCRETE PAVING
- DECORATIVE PEDESTRIAN LIGHTS
- PLAQUES ON SIDEWALK
- PLANT MATERIAL FROM PLANTERS AND INFILL TREES TO MATCH NATIVE **PLANT MATERIAL**
- "GOLDEN GATE PARK" ENGRAVING ON BOULDER MATCHES "INNER SUNSET" BOULDER ON SOUTH CORNERS
- CROSSWALK TREATMENT





#### LINEAR LANDING

- CONCRETE UNIT PAVERS
- DECORATIVE PEDESTRIAN LIGHTS
- PLAQUES ON SIDEWALK TO MATCH GRANITE ETCHING MAP
- PLANT MATERIAL FROM PLANTERS AND INFILL TREES TO MATCH CLIMATE-ADAPTIVE PLANT MATERIAL
- "GOLDEN GATE PARK" COR-TEN STEEL SIGNAGE MATCHES COR-TEN STEEL PLANTERS AT 9TH AVENUE BULB-OUT AND AT 9TH & IRVING.
- CROSSWALK TREATMENT





# 9th AVENUE CONNECTION: EXISTING STREET LIGHTS







## 9th AVENUE CONNECTION: PEDESTRIAN LIGHTS: SAFETY




#### **LEGEND:**



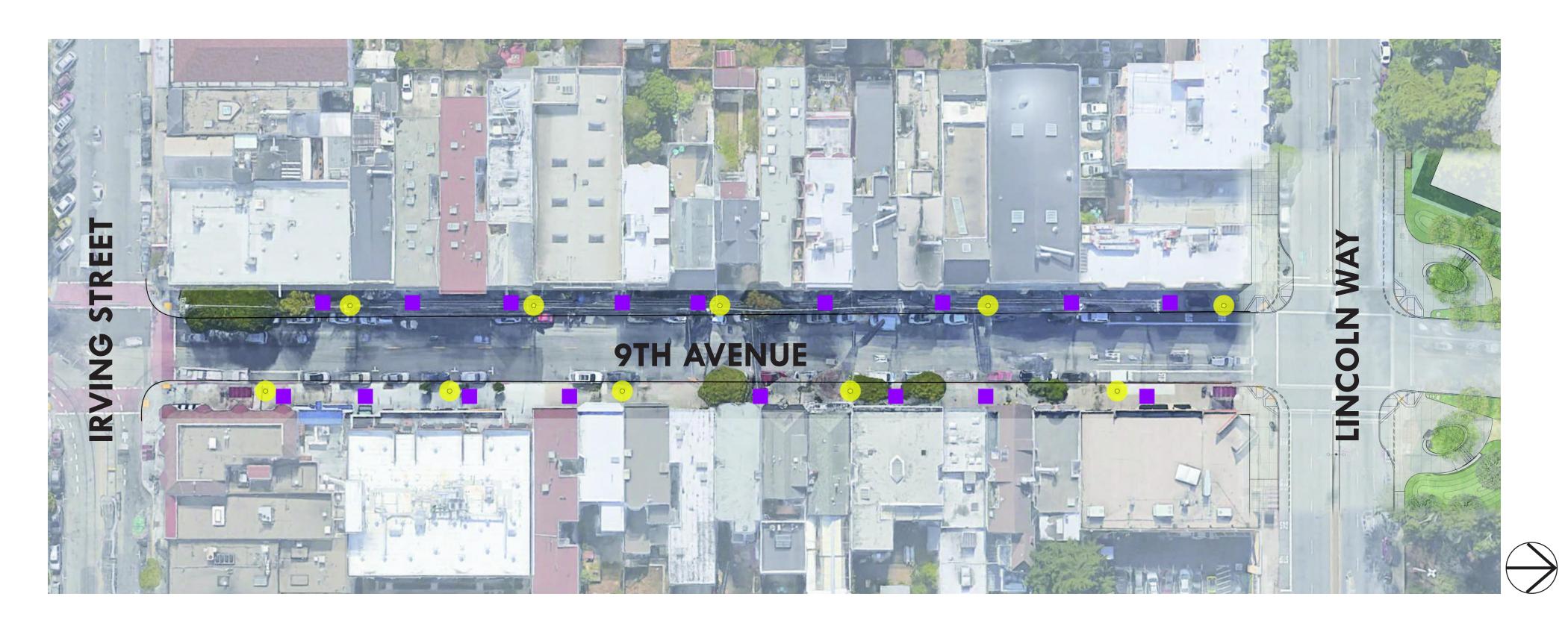
PEDESTRIAN LIGHT







# 9th AVENUE CONNECTION: PLAQUES ON SIDEWALK: NEIGHBORHOOD IDENTITY & WAYFINDING



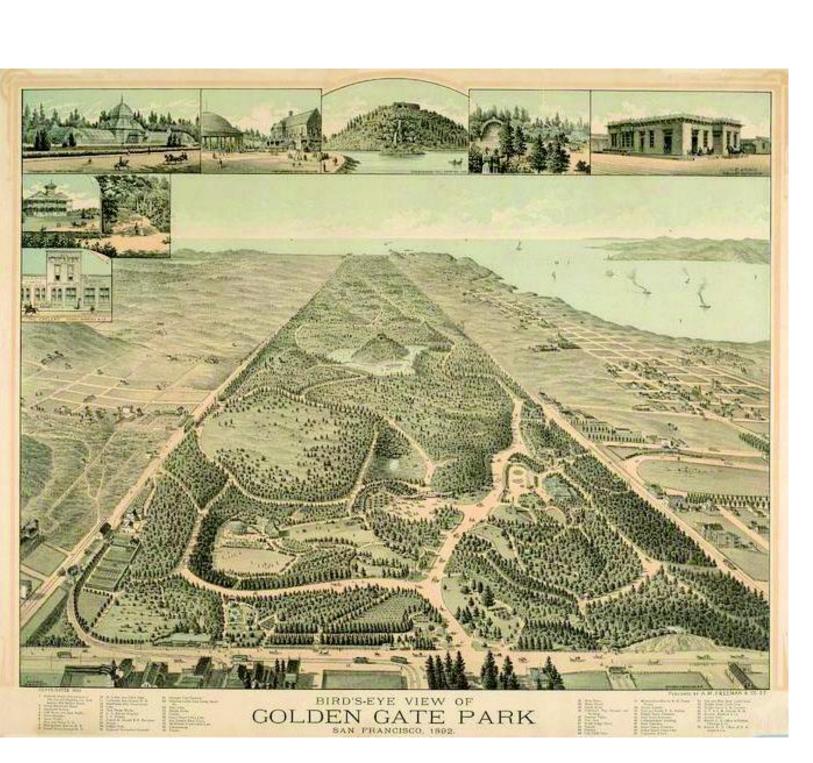
#### **LEGEND:**




PEDESTRIAN LIGHT



**PLAQUE** 









## 9th AVENUE CONNECTION: PLANTERS: DIRECTIONAL GATEWAY



#### **LEGEND:**

PEDESTRIAN LIGHT



**PLAQUE** 



**PLANTER** 












## 9th AVENUE CONNECTION: STREET TREES: INFILL



#### **LEGEND:**



PEDESTRIAN LIGHT



**PLAQUE** 



PLANTER



STREET TREE







## 9th AVENUE CONNECTION: ALL POTENTIAL IMPROVEMENTS



**LEGEND:** 



PEDESTRIAN LIGHT



**PLAQUE** 



**PLANTER** 




STREET TREE



REFERENCE PLAN



TYPICAL 9TH AVENUE STREET SECTION LOOKING NORTH









PLAQUE: LOCAL HISTORY THEME



PLAQUE: HISTORIC FIGURES THEME





PLAQUE: ETCHED GRANITE



SQUARE CORTEN STEEL PLANTER



ROUND CORTEN STEEL PLANTER



INFILL STREET TREES

# OPEN DISCUSSION

# THANK YOU!!!