


San Francisco Public Works Annual Report





San Francisco Public Works Annual Report



# Contents

2	About	62	Cleaning The City
4	Director's Message	64	Love Our City
6	Mission, Strategic Plan	68	Event Cleaning
7	Core Values	72	Public Toilet Unveiling
8	Organization	76	Chinatown Cleaning
12	Budget		
16	Stats	78	Greening
18	Awards	80	Arbor Day
19	Racial Equity Initiative	84	Rain Garden
20	Student Intern Programs	86	Crookedest Street
22	Public Works Week	90	Carolina Green Space
24	Bayview SAFE Navigation Center	92	Oh Rats!
26	Partnering Awards		
28	AIA Conference	94	Public Health & Safety
		96	Street Vending Permit
30	Maintaining The City	100	Southeast Family Health Center
32	Storm Response	104	Castro-Mission Health Center
36	Bridge Damage		
40	Street Paving	108	Streetscapes & Public Spaces
44	Ocean Beach Sand Removal	110	Better Market Street
46	Steam Loop	112	Wentworth Alley
50	Bayview Library	114	Public Murals
52	Monument Steps	116	Elevating Safer Streets
54	Lotta's Fountain		
56	Broadway Tunnel	118	Design
58	SFPD Training Space	120	Southeast Community Center
60	Whimsical Wall	124	Merced Heights Playground
		126	All-Gender Bathrooms
		128	Poem





# About

# **Message From Our Director**



Walk down any block in San Francisco and you'll see an imprint of Public Works. We pave roads, care for street trees, clean the streets, repair retaining walls, design parks and fire stations, issue permits for Shared Spaces, paint out graffiti, plant medians and more. Much more.

With nearly 1,800 employees, a diverse portfolio and an annual operating budget of \$449.3 million, the reach of San Francisco Public Works is vast.

This annual report offers readers a snapshot of the breadth of our work in Fiscal Year 2022-23 – from the response of our dedicated and determined front-line crews during the historic winter storms to the opening of the Southeast Community Center, which quickly emerged as both a beautiful and practical neighborhood gem in the Bayview. The report spotlights both our core services and our out-of-the-ordinary work.

The annual report also highlights the behind-the-scenes structure of the de-

partment: Our organizational chart, core values, budget, strategic plan and racial equity initiative, all of which tie into our mission of enhancing the quality of life in San Francisco by providing outstanding public service.

There has been much talk in recent years about how Public Works can best provide that outstanding public service. In 2020, San Francisco voters approved a ballot measure to cleave the department in two, essentially keeping the design, engineering and permitting functions with Public Works and creating a new Sanitation and Streets Department to focus on operations, chiefly street cleaning, urban forestry and building and street repair.

Over the next two years, we put a tremendous amount of effort into mapping a meticulous plan on how to make the separation work and assessing the impacts on cost and the delivery of projects and services. What we discovered is how much the two sides of the house need each other to function efficiently and effectively.

The findings were clear: The mission of delivering exceptional public service would be diminished by the split. The Board of Supervisors agreed and placed a measure on the November 2022 ballot to keep the department whole. The proposition passed with overwhelming voter support.

These ballot measures were not the first transformations of Public Works and they won't be the last; the functions and configurations of City departments morph over time to meet changing needs and priorities.

Just outside my office door is a repository of the department's annual reports dating back to our founding in 1900. Not only do they provide a rich history of Public Works, but they tell the story of San Francisco – a tale of rebirth, perseverance and evolution. With more yet to come.

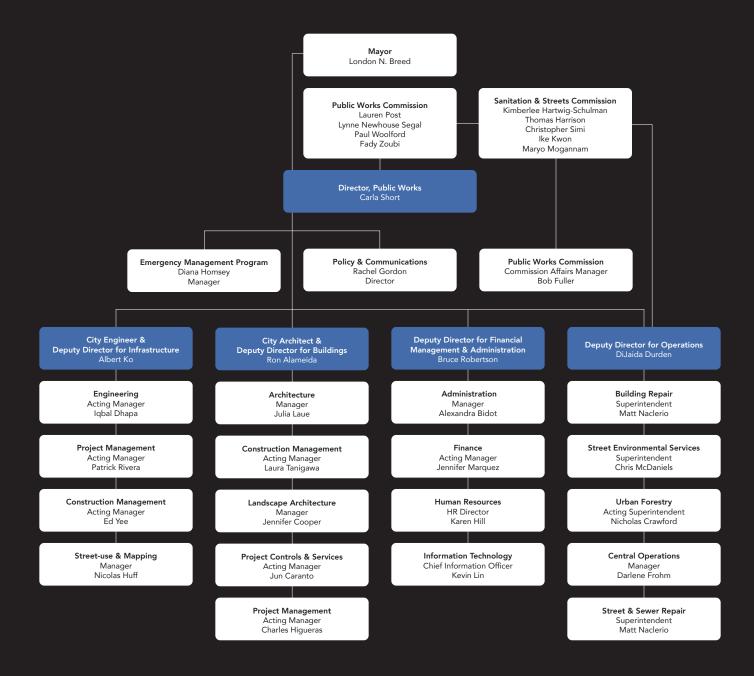
Calagort

Carla Short, Director



### Mission **Core Values** Enhance the quality of life in San Francisco by providing An aspirational set of beliefs and commitments for how we outstanding public service. treat each other. We design, build, operate, maintain, green and improve the They explain who we are as an organization and reflect our City's infrastructure, public right of way and facilities with skill, collective, fundamental beliefs. pride and responsiveness in partnership with the San Francisco Our core values are constant, essential and enduring as they community. embody the traits and qualities that represent Public Works' highest priorities. **Strategic Plan** Respect • We treat each other with respect. • We communicate openly and fully. A living document that drives what we do at Public Works. • We listen to one another, to our clients and to the It helps us make informed decisions about where to best direct • We value the safety of our workforce and the public. our resources efficiently and effectively. Integrity Goal 1 • We behave with integrity. Be the best place to work. • We work together as one team. • We are accountable to ourselves, to each other and Goal 2 to the public. Drive innovation and exceptional service. • We are all responsible for our successes and failures. • We practice safety every day. Goal 3 Improve and inspire stewardship of public spaces. Responsiveness • We are responsive to the diverse needs of all communities. • We pursue new ideas and ways of working. • We celebrate our accomplishments. • We incorporate safety as a key to quality customer service.

# **Organization**



San Francisco Public Works
City and County of
San Francisco

Headquarters
49 South Van Ness Ave.
San Francisco, CA 94103

Operations Yard 2323 Cesar Chavez St. San Francisco, CA 94124

### **Director's Office**

### **Communications and Public Affairs**

The office keeps the public and staff informed of the department's services, projects and programs through mass media, social media, websites, community meetings and other outreach activities. The team produces reports and the monthly community and employee newsletters, briefs elected officials and troubleshoots constituent concerns. The team also oversees media relations and organizes press conferences and special events to celebrate projects.

### **Emergency Management Program**

The program works to continuously improve our capability to prepare for, respond to, and recover from both natural and human-inflicted disasters.

### **Building Design and Construction**

### City Architect and Deputy Director for Buildings

The Building Design and Construction Division provides comprehensive planning, project management, architecture, building construction management, contract support and compliance monitoring, hazardous materials investigation and abatement, materials testing, quality assurance, and control services for the development of new buildings and the modernization of existing buildings, facilities and public urban landscapes. Most of this work is often informally referred to as the department's "vertical construction." The Building Design and Construction Division includes the following bureaus/programs:

### Architecture

Provides programming, architectural design, site and master planning, conceptual design and construction support services. The bureau's architects work closely with client City departments and community groups to create architecture within the urban context that reflects the uniqueness of San Francisco neighborhoods.

### **Construction Management**

Implements project plans overseen by the Project Management, Architecture and Landscape Architecture bureaus. This group of technical staff safeguards the construction and delivery of capital projects and ensures compliance with the project design. Construction Management staff review materials used in construction, oversee environmental services and enforce construction and building codes.

### Landscape Architecture

Provides design services and oversees them into construction, including renovation and new construction, for City departments. Landscape architecture projects include streetscapes, plazas, green infrastructure and stormwater management, parks and recreation facilities, and the design of any outdoor spaces associated with public building projects throughout San Francisco.

### **Project Management**

Delivers major building capital projects from planning, design and regulatory approval through construction. The bureau delivers a variety of major building projects on behalf of City agencies and handles the stewardship of major capital standalone building projects as well as overarching programs related to emergency services and public safety. Project management supervises many of the City's capital bond programs, including the Earthquake Safety and Emergency Response (ESER) Bond.

### **Project Controls and Services**

Provides specialized services, such as materials testing, contract preparation, site remediation and contract management, with a focus on buildings, infrastructure and institutional and transportation projects.



### Infrastructure Design and Construction

### City Engineer and Deputy Director for Infrastructure

The Infrastructure Design and Construction Division provides engineering planning, project development, design, construction management and consulting services for a range of capital improvement projects and maintains the City's right-of-way infrastructure, including streets, structures, sidewalks, curb ramps and streetscapes. Most of the work of this division is often informally referred to as the department's "horizontal construction." The Infrastructure Design and Construction Division includes the following programs/bureaus:

### Engineering

Provides technical services in the following engineering disciplines: hydraulic, civil, electrical, mechanical and structural. Each of these groups plans and designs technical work for infrastructure and building projects for Public Works and other City departments.

### **Construction Management**

Implements the project plans designed by Project Management, Engineering and other City agencies' staff and safeguards the construction and delivery of capital projects by providing professional construction management and inspection services and enforcing all applicable codes.

### **Project Management**

Delivers major infrastructure capital projects from planning, design and regulatory approval through construction. The burea delivers a variety of major public infrastructure projects on behalf of Public Works and other City agencies.

### Street-use and Mapping

Ensures that City sidewalks and streets are safe and accessible by permitting and inspecting the use of the public right of way, including the installation of sidewalk.

### **Finance and Administration**

# Deputy Director for Financial Management & Administration

The Finance and Administration Division includes administrative units that provide budget, capital planning, analytical, performance management, contract administration and information technology support services for the department. The costs of the division are accounted for in the City's budget system under "General Administration," as well as reflected as overhead charges. The programs within the Finance and Administration Division include:

### Finance

Oversees budget preparation; capital planning, analysis and reporting; grants research and administration; accounting and contract administration. Finance also prepares analyses and produces reports to implement and manage the department's projects and programs. This includes the creation and monitoring of the annual budget; preparation of an annual indirect cost plan; participation in bond authorizations and sales; development of the capital plan and grant proposals. Accounting responsibilities include reviewing and entering financial and purchasing transactions; preparing grant billings and account analyses; recording of construction in progress and entering information on fixed assets; collecting revenues; disbursing funds and guiding funds through required procedures until final liquidation. Contract Administration is responsible for advertising bids; distributing plans and specifications; receiving bids; processing documents; handling bid protests; awarding contracts and ensuring compliance with insurance, bonding and licensing requirements.

### **Planning and Performance**

Monitors key activities of the agency to improve the quality of services delivered as well as support the creation, monitoring and measurement of the department's strategic plan.



### **Human Resources**

The Human Resources bureau oversees a full portfolio of employee services, including recruiting, hiring, onboarding, training and development, compliance with anti-discrimination laws, accommodations, payroll and benefits, leaves, labor relations, contract negotiations and environmental health and safety. The department's human resources functions had been under the Office of the City Administrator but were transferred to Public Works, starting this fiscal year. The change provides Public Works an opportunity to build an operation from the ground up, tailored to the department's own human resources needs.

### Information Technology

Designs, programs, operates and maintains all department-wide automated information systems and equipment. Services include process analysis and planning; software development, configuration and implementation; network and hardware installation; technology operations; help desk and security; and software support and system compliance functions.



### **Operations**

### **Building and Street Repair**

Provides professional construction, repair and remodeling services to City-owned facilities; provides emergency-repair services 24 hours a day to ensure that the police, fire department and other public safety operations are fully functional; and oversees paving and street repair work, including patch paving and filling potholes, as well as sewer repair, which includes brickwork.

### **Central Operations**

Includes the Office of Community Engagement, which runs community programs, including Graffiti Watch, Community Clean Team, Adopt-A-Street, urban harvesting and street parks. The office also oversees the Outreach and Enforcement Team, the department's apprenticeships programs and the Pit Stop public toilet program.

### **Street Environmental Services**

Cleans streets and curbs using mechanical street sweepers; removes graffiti; adds, removes and replaces litter receptacles; and oversees manual cleaning work crews. Although sidewalk maintenance remains the responsibility of property owners, the bureau sweeps and cleans sidewalks in heavily used commercial corridors and steam cleans human and dog waste and other biohazards.

### **Urban Forestry**

Responsible for median maintenance, tree planting and maintenance of all street trees. In addition, the bureau's Cement Shop repairs sidewalks and medians and builds curb ramps.



# Budget FY 2022-23 (millions)

\$449.3

**Total Budget** 

Infrastructure Design & Construction

**Street Environmental Services** 

**Building & Street Repair** 

**Urban Forestry** 

**Street-use & Mapping** 

**Building Design** & Construction

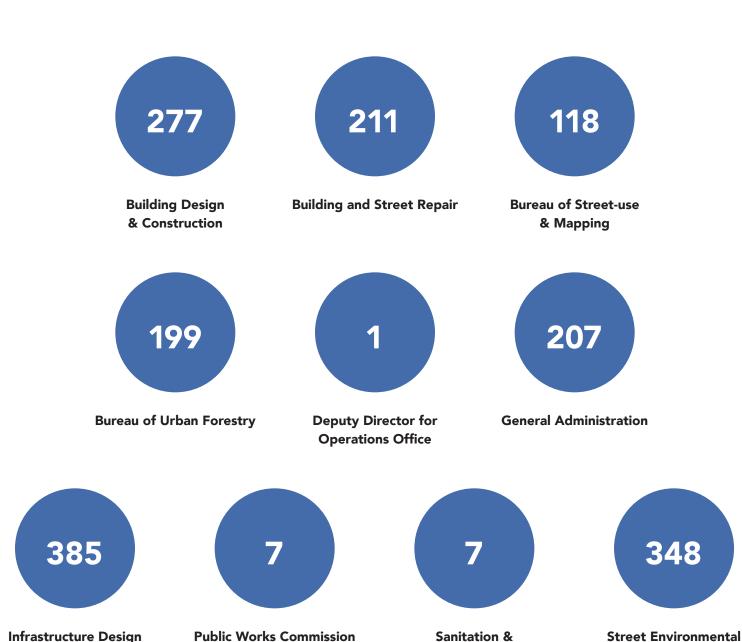
**General Administration** 

Sanitation & Streets Director

> **Public Works Commission**

# **Bureau Position Summary** FY 2022-23

## **Number of positions**



Sanitation &

**Streets Commission** 

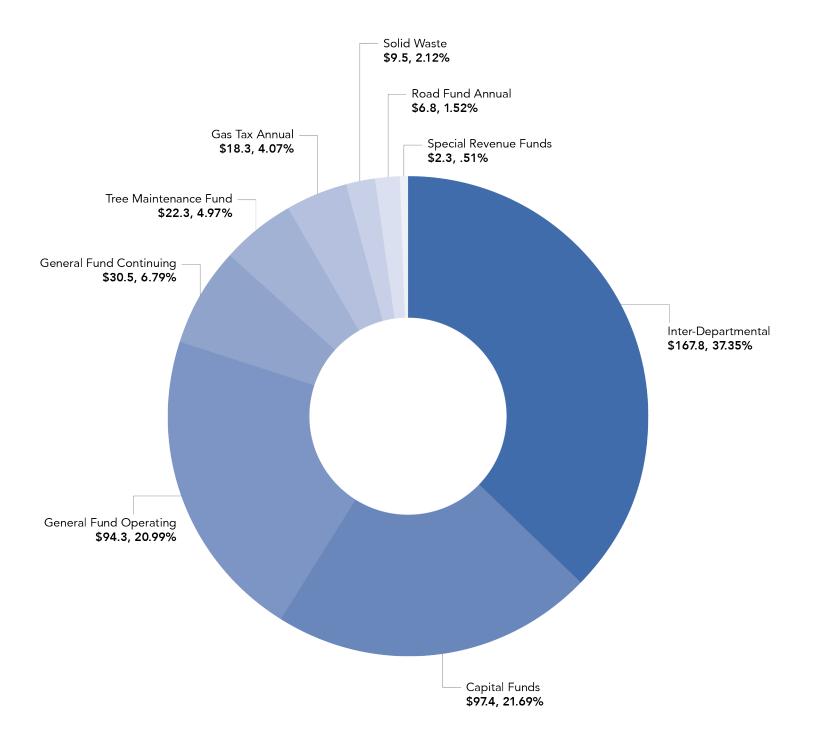
**Services** 

12 13

& Construction

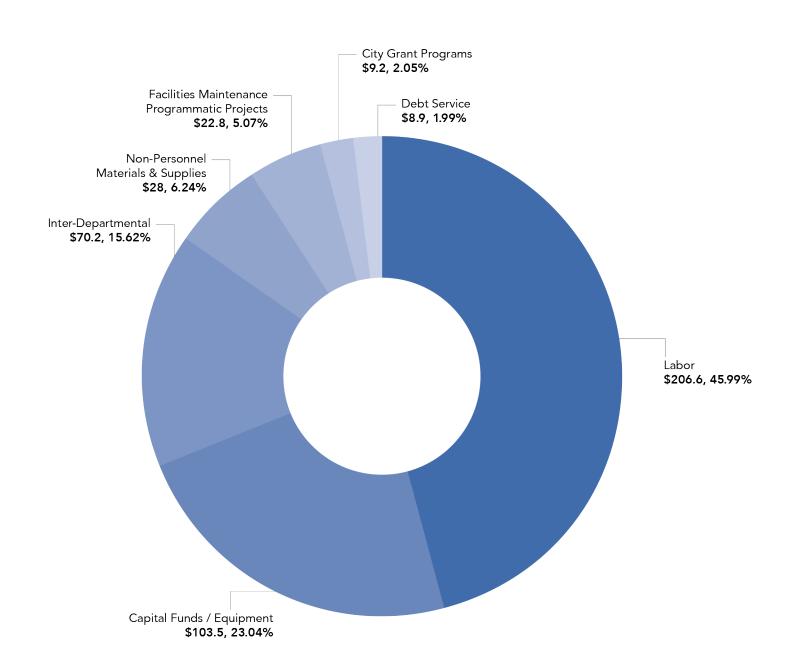
# Funding Sources FY 2022-23 (millions)

Total Budget \$449.3 M



# Budget Uses FY 2022-23 (millions)

Total Budget \$449.3 M



Stats

Pavement Condition Index (PCI Score)

507
Blocks Paved

12,876
Potholes Filled

699
Curb Ramps Constructed

1,011
Trees Planted

47,216
Sidewalks Repaired (Square Feet)

25,421
Debris Picked Up
(Tons)


163,902 Swept By Mechanical Sweepers (Miles)

53,228
Graffiti Services Requested

152,504

Street Cleaning Services Requested


# **Awards**













# Mariposa Pump Station Improvements Project 2023 San Francisco Collaborative Partnering Award: Building Projects under \$20M - SILVER

- 2. Van Ness Improvement Project
  2023 San Francisco Collaborative Partnering Award: Public Infrastructure Projects over \$20M BRONZE
- Traffic Company & Forensic Services Division Facility
   2022 San Francisco Collaborative Partnering Award: Building Projects over \$20M SILVER
- 4. Southeast Water Pollution Control Plant 042 Seismic Retrofit and Rehabilitation 2022 San Francisco Collaborative Partnering Award: Infrastructure Projects under \$20M SILVER
- Angelo J. Rossi Pool
   2022 San Francisco Collaborative Partnering Award: Building Projects under \$20M SILVER
- 6. Bayview SAFE Navigation Center
  Metal Architecture magazine: 2022 Design Award

# Racial Equity Initiative



In the summer of 2019, Public Works launched its Racial Equity Initiative with the intention of identifying racial equity issues within our department and examining how we deliver our programs and work with the community. In January 2021, Public Works released its Racial Equity Action Plan, which laid out an action item matrix to guide the implementation of projects to make our department an anti-racist organization. The plan is based on qualitative and quantitative data and is integrated into department-wide initiatives, including the strategic plan and Public Works Stat.

In January 2023, we launched our homegrown, in-house, monthly series based on Inspecting Our Foundation, a reexamination of Public Works' history through a racial equity lens, which we published in 2022. Topics were chosen to reflect on Public Works' role in San Francisco history and included Indigenous perspectives on public space; race, redevelopment and the Western Addition; Chinatown alleyways; and community design and the Bureau of Landscape Architecture. This series complemented the educational and community-building work of

our heritage month celebrations, including Black History Month, Asian American Pacific Islander Heritage Month, Pride and Latinx/Hispanic Heritage Month.

In addition, we launched workplace projects to support better communication among staff and supervisors, develop a mentorship program, broaden recruitment strategies, support staff in their professional development dreams and generally foster an organizational culture of belonging where each employee can reach their potential and thrive.

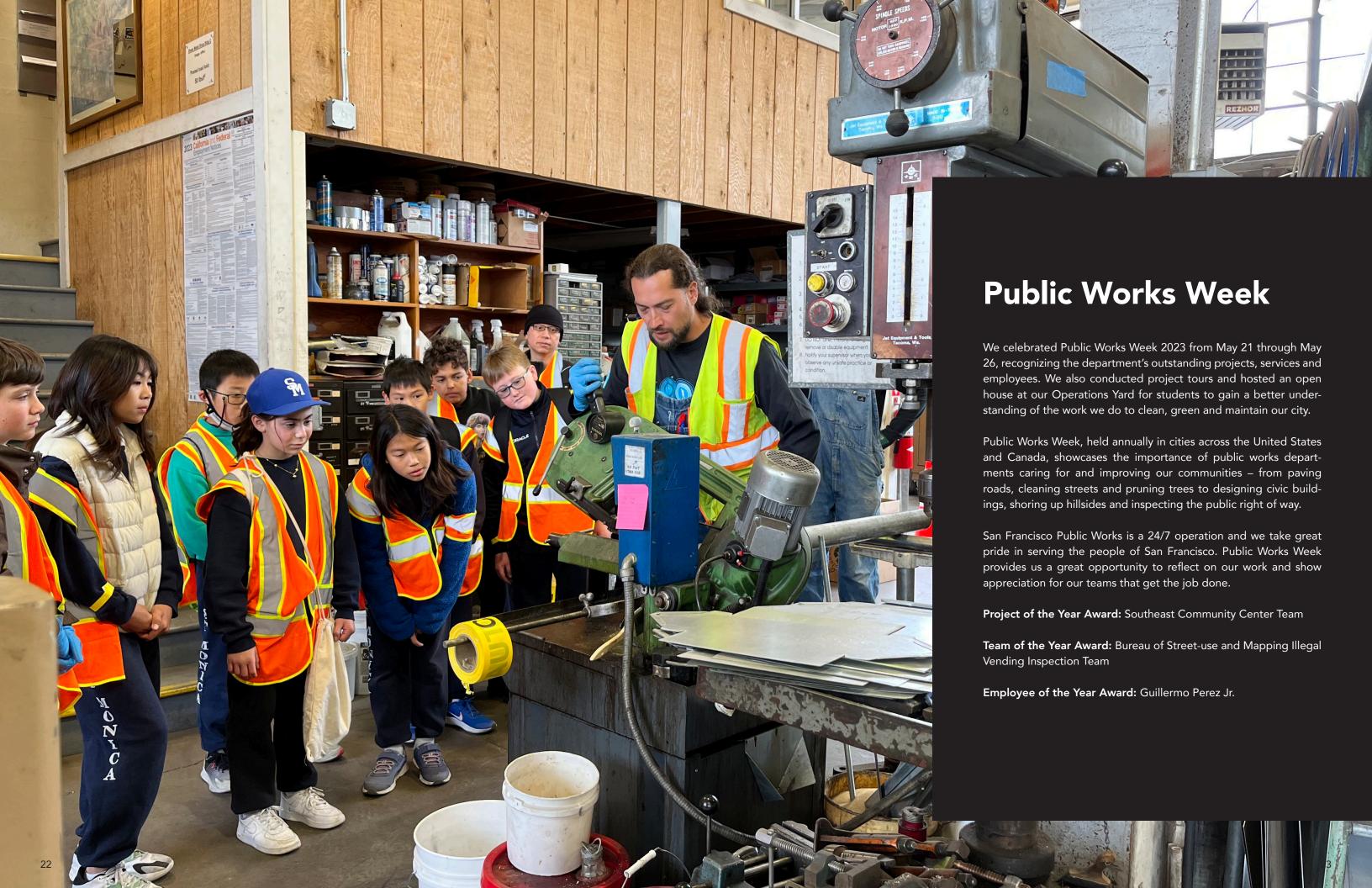


# Student Intern Programs

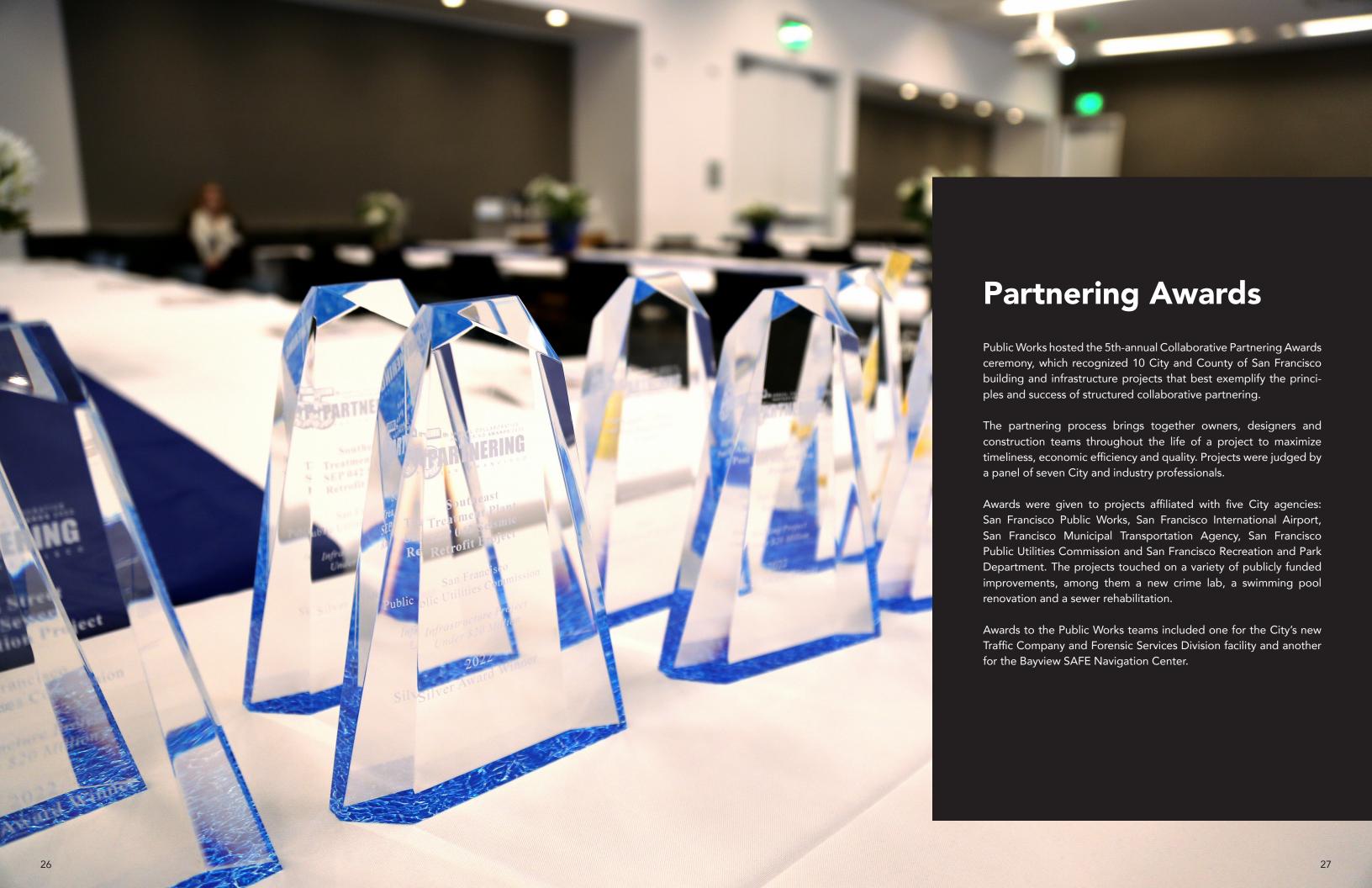
After two years of predominantly hosting interns remotely due to the COVID-19 restrictions, Public Works' paid college internship program was back in full swing during the summer. The reboot would not have been possible without the efforts of the department's internship and human resources team. They work year-round to attract hundreds of students from around the country to apply for a Public Works internship.

The internships target college students and recent graduates who are interested in engineering, architecture, landscape architecture, urban forestry, permits and inspections, IT and project and construction management. Many of our interns go on to become full-time Public Works staff after graduation.

To reach as many students as possible, we were creative in our recruitment approaches, sending out email blasts, tapping into an extensive contact list of professional societies and holding informational sessions with student groups and honors societies from dozens of universities.



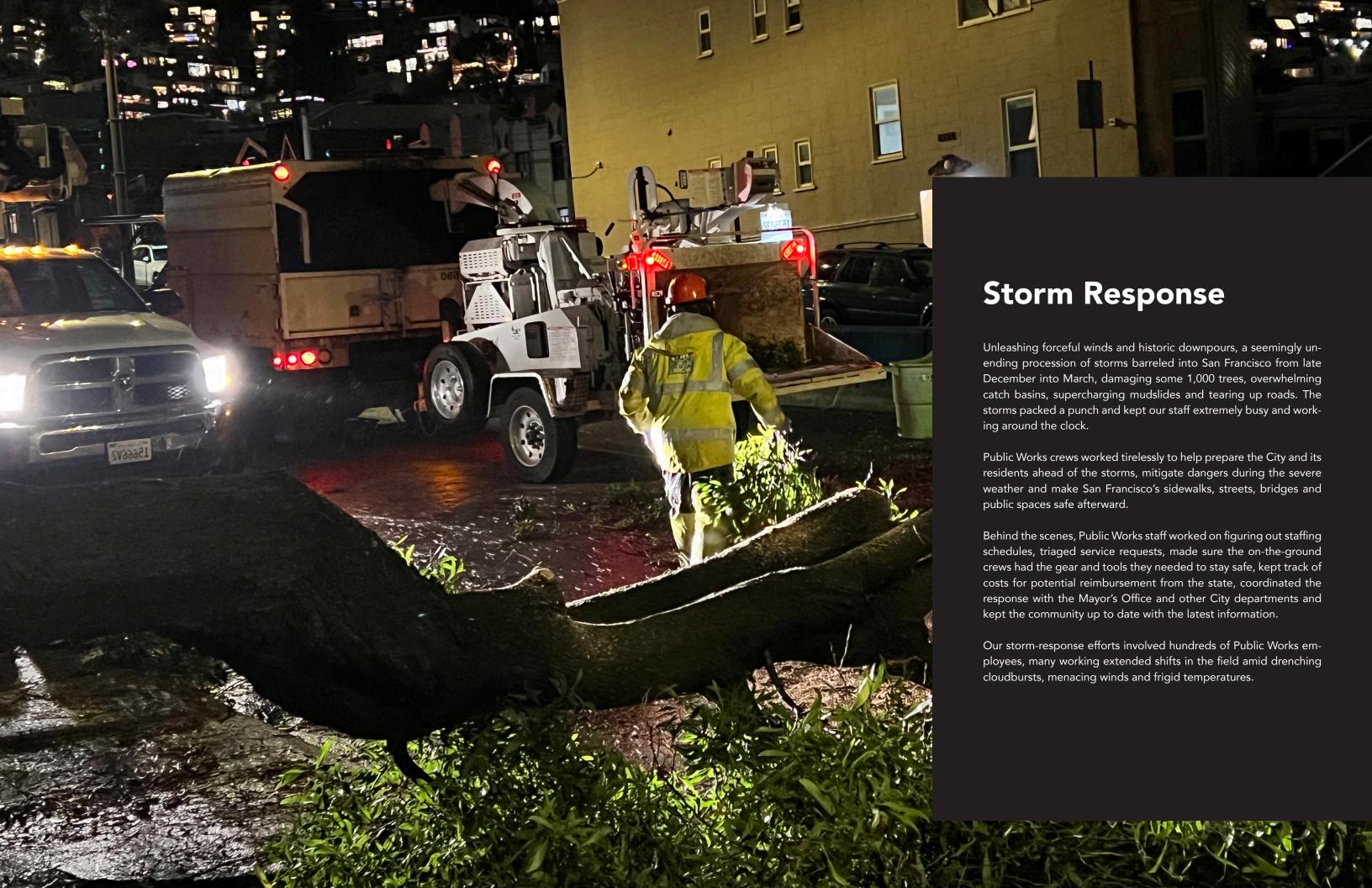








# Maintaining The City



The urgent response and cleanup operations were immense, with Public Works coordinating closely with other City departments, including the Department of Emergency Management, San Francisco Public Utilities Commission, San Francisco Fire Department, San Francisco Police Department, San Francisco Municipal Transportation Agency, SF311, Department of Homelessness and Supportive Housing and others.

Those efforts added up to some staggering figures:

### 35,617 Sandbags Distributed

If placed in a straight line, they would reach from San Francisco City Hall to Oakland City Hall.

To help minimize flooding of properties, the City distributed sandbags to San Francisco residents and businesses free of charge. The San Francisco Public Utilities Commission dropped off pallets of sandbags at areas prone to flood- 1,304 Catch Basins Cleared ing, such as Folsom and 17th streets, prior to the start of the rainy season. Public Works, meanwhile, made sandbags available to any San Francisco resident or business.

San Francisco, like cities and counties across the rainsoaked region, saw a huge surge in demand for sandbags that outpaced the readily available supply. Our finance team worked throughout the New Year holiday and the weeks that followed to source more sandbags - competing with other jurisdictions. We found vendors as far away as Stockton and Tracy who had some to sell.

### 2,744 Emergency Tree Orders

Public Works Bureau of Urban Forestry tree crews were front and center throughout the winter storms, working non-stop on service requests for downed street trees, fallen limbs and precariously hanging branches. Some trees and limbs were threatening property, blocking roads and falling on overhead power lines. Rounding out the service requests were urgent calls to trim and prune trees during the squalls to keep them from failing.

Our arborists worked in heavy rains and howling winds wielding chainsaws, handsaws and axes, at times 30 feet or more above the ground in bucket trucks. Some jobs took many hours to complete - with the focus on potential hazards to property and people.

### 4,955 Potholes Fixed

One result of the heavy rains was an increase in potholes. Typically, our crews patch 600 potholes a month, but because of the winter storms, thousands of them needed patching. Our street repair crews responded and filled the potholes using both cold and hot patches to smooth out the divots and remove immediate hazards for drivers, pedestrians and bikers.

Coordinating with the San Francisco Public Utilities Commission, our street cleaning staff went full throttle clearing catch basins of leaves and debris to address flooding at intersections. Public Works crews cleared the catch basins at the surface; the San Francisco Public Utilities Commission, which runs the system, was responsible for clearing the drains below ground, using specialized equipment such as vacuum trucks.

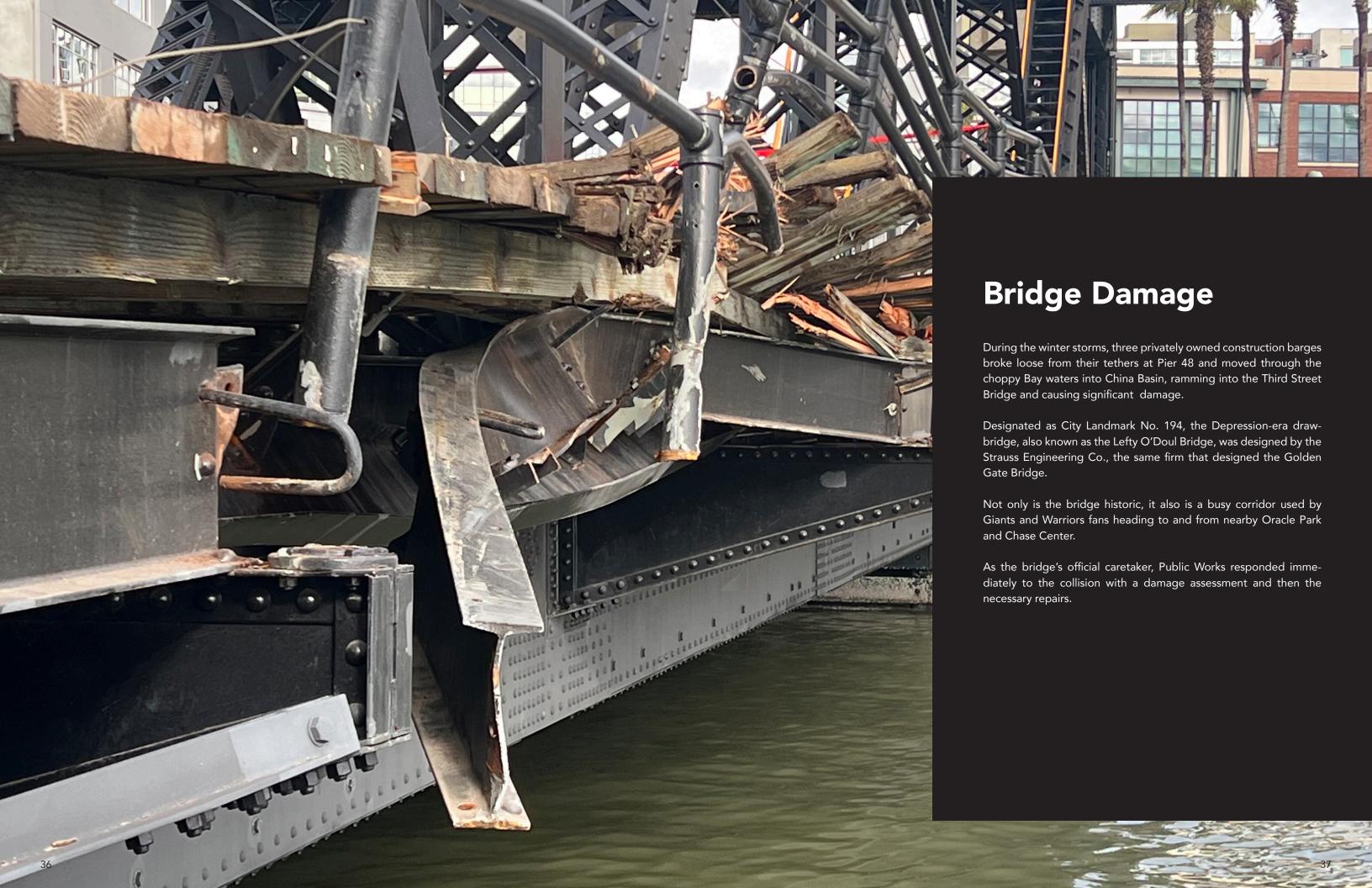
### 818 Repair Requests


The storms kept our Public Works trades workers busy, too. Our roofers, plumbers, glaziers, electricians, carpenters, sheet metal workers and painters jumped into action, fixing City buildings affected by the unrelenting wind and rain. There were service orders for everything from leaky roofs to overflowing drains.

### 29 Rockslides and Mudslides

Public Works engineers kept close watch on potential rockslides and mudslides during the storms. They assessed the damage, recommended short-term safety measures, such as shutting down a street or placing k-rails at the site to catch falling rocks, and started working on longer-term fixes if they were warranted. In the case of rockslides or mudslides, our street repair and street cleaning crews jumped in to clear rocks, place sandbags, set up barricades and flush the mud and muck off the streets.







It took a mix of Public Works staff to get the bridge up and running again. In addition to structural and stationary engineers who did the structural assessment, the group included carpenters, sheet metal workers, finance professionals and a project manager to see the first phase of restoration work through to completion, ensuring the bridge was made safe and could remain in use.

The initial evaluation by the engineers showed that a portion of the east-side wooden sidewalk was heavily damaged, including several steel beams below it and the guardrail above. Also damaged were the east-side concrete sidewalk and fender piles on the northern end of the bridge, which were shoved out of place.

In addition, the historic watchman's house was hit hard and sustained significant damage. But, thankfully, the underlying structural integrity of the bridge and deck remained in good shape.


The first step was for our Bureau of Building and Street Repair crews to secure the site so that the area was safe for pedestrians, bicyclists and drivers.

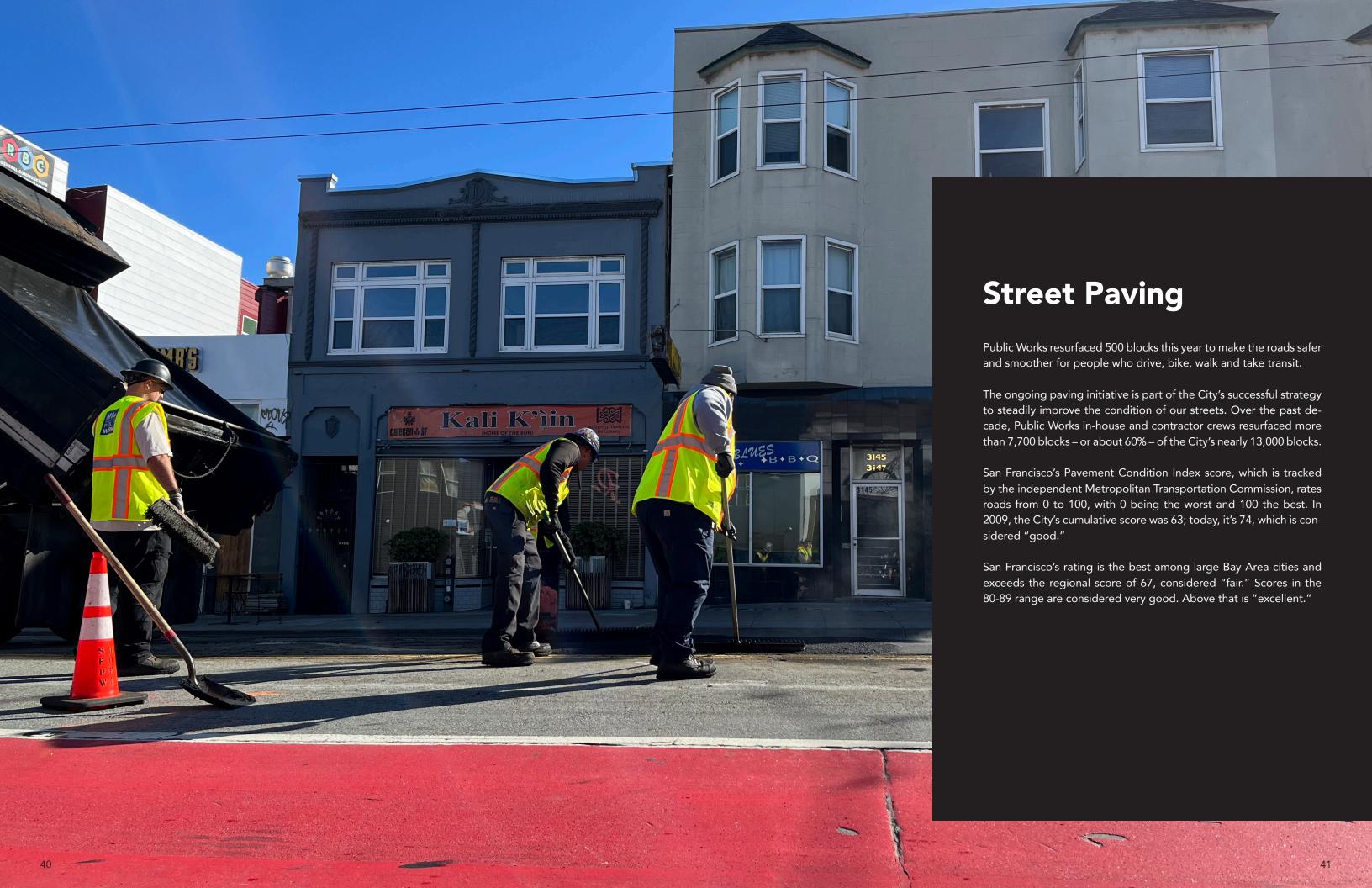
Within about a month, Public Works staff had the bridge up and running again, after testing the drawbridge and checking the rack beam, pinions, leaf locks, motors and traffic control devices.

The Coast Guard was then alerted that the drawbridge was operational and safe and that the boating public could once again request lifts to navigate through the Mission Creek Channel.

However, the east-side wooden walkway, which was badly damaged, remained closed. The needed repairs included restoring the sidewalk's timber planks and railing, the support steel below and damaged concrete curbs. Repairs to the severely damaged operator's house, supporting pier structure and northside fender pile system also were needed. The preliminary cost estimate for the fixes was \$6.5 million. Public Works worked to identify potential funding sources for both the short term and future, including federal disaster funds and insurance for the operators of the privately owned construction barges that caused the damage.

Prior to the barge damage, Public Works, as the bridge operator, wrapped up a major rehabilitation project in 2020 to extend the life of the steel-and-concrete structure.







## The Public Works Street Resurfacing Program budget for this fiscal year totaled \$77.3 million and was funded with local and state money.

Among the streets repaved were Golden Gate Avenue, Junipero Serra Boulevard, Mariposa Street, Bryant Street, improvements benefit all neighborhoods. It's no secret that Shafter Avenue and Vallejo Street.

When selecting the blocks, the Street Resurfacing Program Team considers a number of factors: roadway condition, use - streets with public transit and bike lanes, for example, are prioritized - and whether the paving project can be combined with other projects, such as sewer upgrades.

We also look at geographic equity to make sure the street San Francisco, like communities across the West, was hit hard by potholes with the incessant storms.

The heavy rainfall kept our crews working extra shifts, seven days a week, to catch up. Roads that are in good shape to begin with reduce the chance of potholes forming, amplifying the importance of our proactive paving initiative.



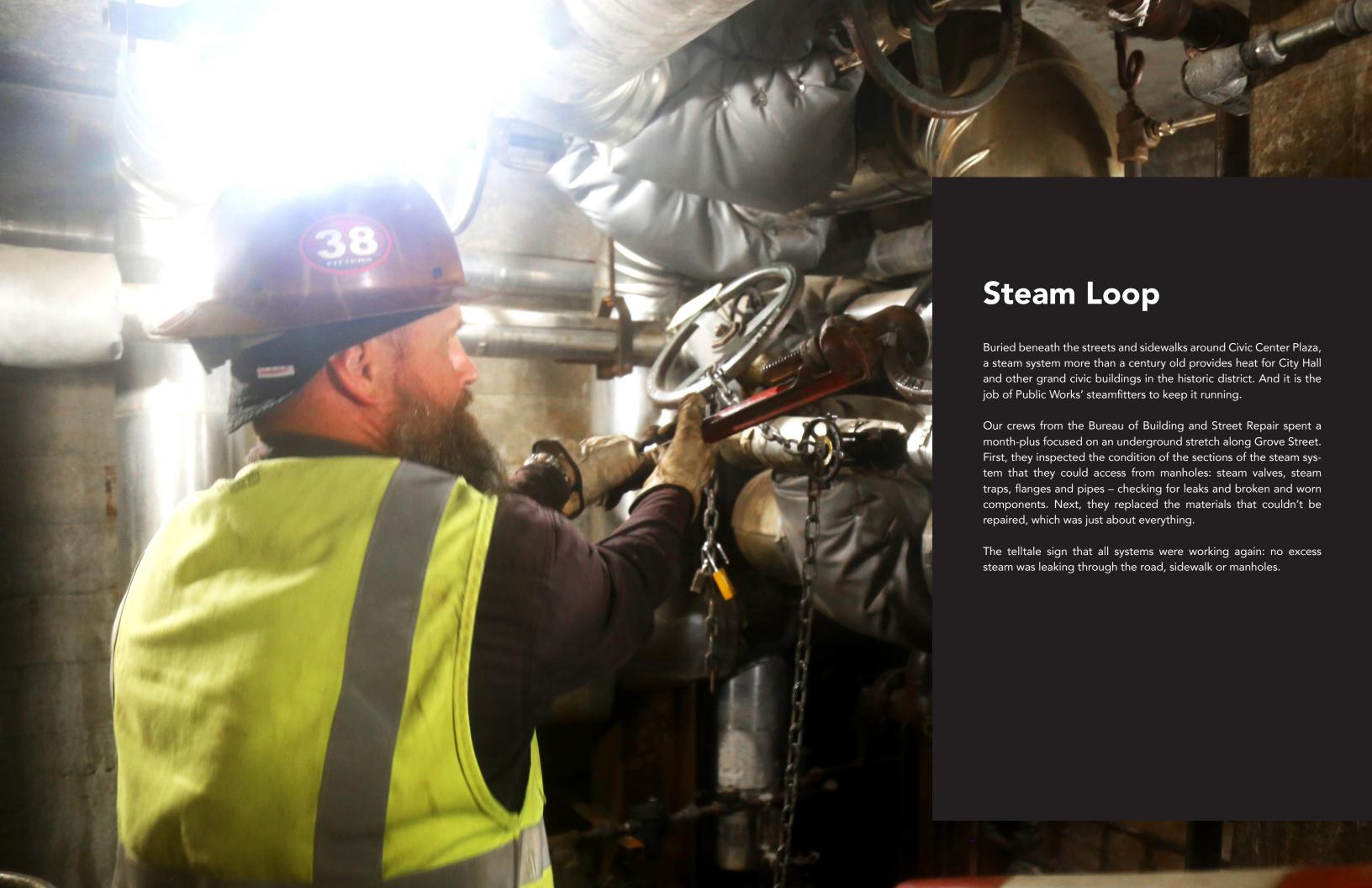


# **Ocean Beach Sand** Relocation

At the beginning of the summer, Public Works crews carried out the annual Ocean Beach sand relocation operation to reduce the likelihood of sand buildup on the adjacent Great Highway. In recent years, sand buildup has significantly worsened due to climate change, drought and sustained high winds. This year, approximately 43,000 cubic yards of sand were moved away from the road and toward the ocean.

The team used front-end loaders, backhoes and other heavy machinery to reduce the height and width of the sand dunes. Our Bureau of Building and Street Repair crews removed sand at the seawall between Noriega and Santiago streets and addressed the excessive accumulation of sand at Judah Street and other hard-hit areas. These efforts have been shown to delay the natural progression of sand incursion onto the Great Highway.

The work was done in coordination with the federal Golden Gate National Recreation Area. Public Works has a small window to perform the annual sand redistribution work; it must be timed to make sure crews do not disturb the Western Snowy Plover, a small shorebird that is protected under the U.S. Endangered Species Act. The plovers can be found at Ocean Beach about 10 months out of the year but take off in the spring or early summer to nest in other coastal areas and inland salt flats.





The Civic Center steam loop system began operating in 1915 to service the emerging government and cultural district. All required heat to keep the people who work in and visit the buildings warm. Steam heat was in vogue at the time. Feeder pipes run steam into the buildings; its heat is released through building radiators for warm-air comfort. To supply steam to the loop, the City operated a powerhouse at Larkin and McAllister streets that was built the same year as the loop.

The Civic Center steam loop system began falling into disarray in the 1970s. The plan was to rebuild it, but the City didn't move forward because of lack of funding. Portions of the loop were decommissioned after the aging infrastructure gave out. The powerhouse was shuttered in the mid-1990s but remains standing, with its conspicuous rooftop smokestack now held up by braces.

Today, the Civic Center steam loop serves City Hall, the Bill Graham Civic Auditorium, the Department of Public Health headquarters and the Civic Center Courthouse, which opened in 1998. San Francisco purchased 30 million pounds of steam to heat the Civic Center facilities this year.

Meanwhile, these portions of the steam loop have been sprouting leaks and sending steam up through manholes, sidewalks and streets.

Maintenance has been sporadic over the years due to budget constraints, but this year the Bureau of Building and

Street Repair repaired the known leak trouble spots and took care of basic maintenance, such as lubricating the expansion joints and replacing worn equipment, along Grove Street. Crews also made a needed fix in front of the historic City Hall on Dr. Carlton B. Goodlett Place.

The steam, which runs at 350 degrees Fahrenheit, was shut off to keep our crews from getting scalded. The team worked carefully and systematically and kept a close watch on a gas-level monitor to be sure a constant flow of fresh air was pumped into the manhole through a ventilation tube.

Despite this round of repairs, more leaks are expected to emerge, given the condition of the system.

Meanwhile, the City is exploring different options for how to best move forward, including whether to rebuild the existing steam loop or build independent electric steam systems for each building that still would conform with federal rules pertaining to historic buildings.















# **Lotta's Fountain**

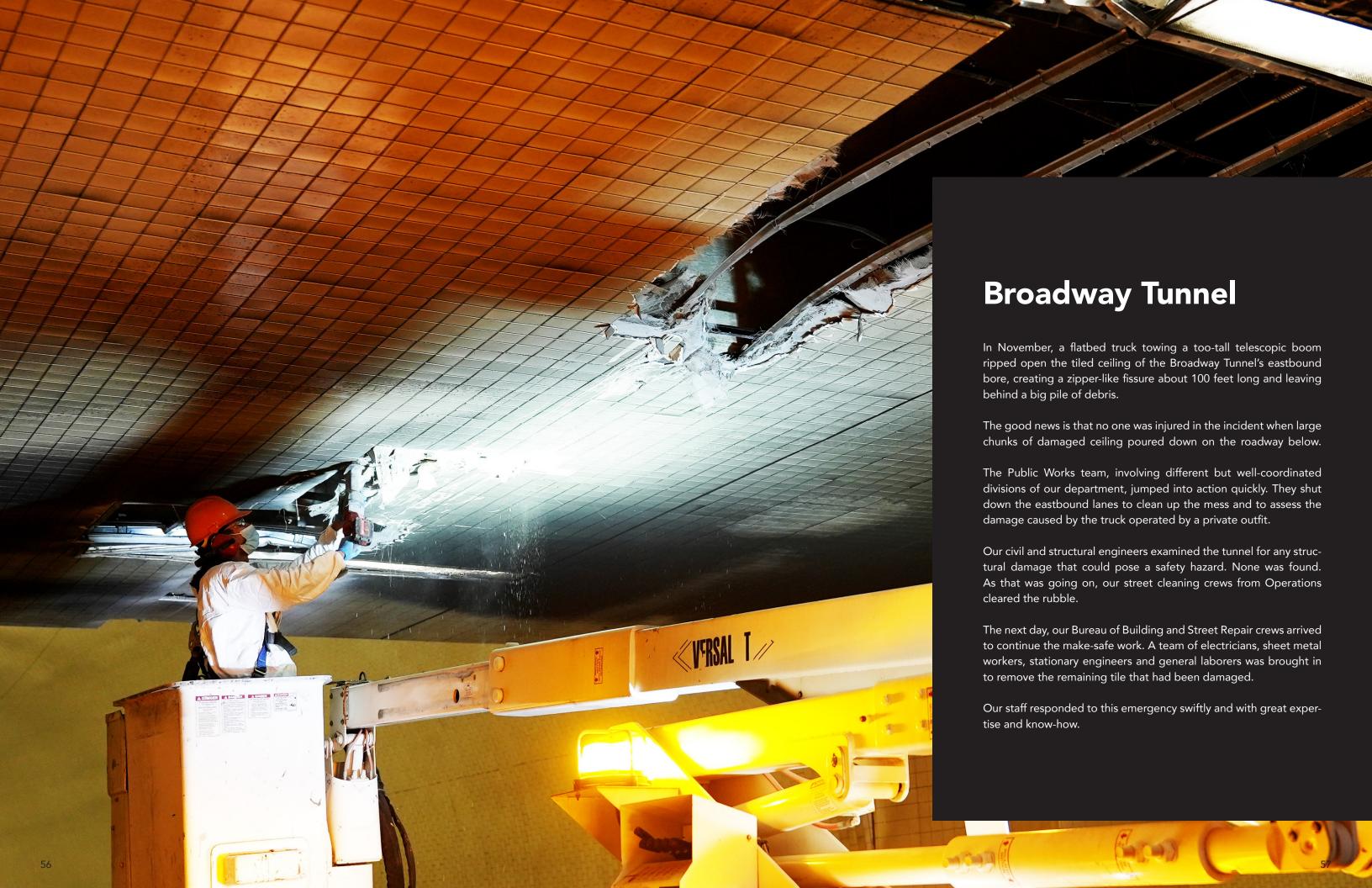
Every year on April 18, at 5:12 a.m., Lotta's Fountain – gifted to the City by its namesake, the famous Golden Era theater star Lotta Crabtree – is thrust into the spotlight to commemorate one of San Francisco's darkest hours and serve as a reminder of the City's resilience and grit.

City officials and history buffs gather at the fountain to mark the anniversary of the devastating 1906 earthquake, a violent 7.9-magnitude quake that rattled residents awake and left much of the City decimated to rubble, fires raging for days.

Perched atop a granite base on a pedestrian island at the bustling intersection of Market, Geary and Kearny streets, the landmark was one of the few sources of water following the calamity and served as a meeting point for San Francisco residents after the catastrophe.

But at a century-and-a-half old, even the sturdiest of drinking fountains needs a regular checkup, which is why Public Works' skilled plumbers, electricians and stationary engineers conducted a thorough cleaning and inspection of the cast iron fountain, its 8-foot column, inner workings and embellished light fixture.

This year, like every year, our crews made sure the historic landmark sparkled, shined and was in good working condition for the anniversary event.

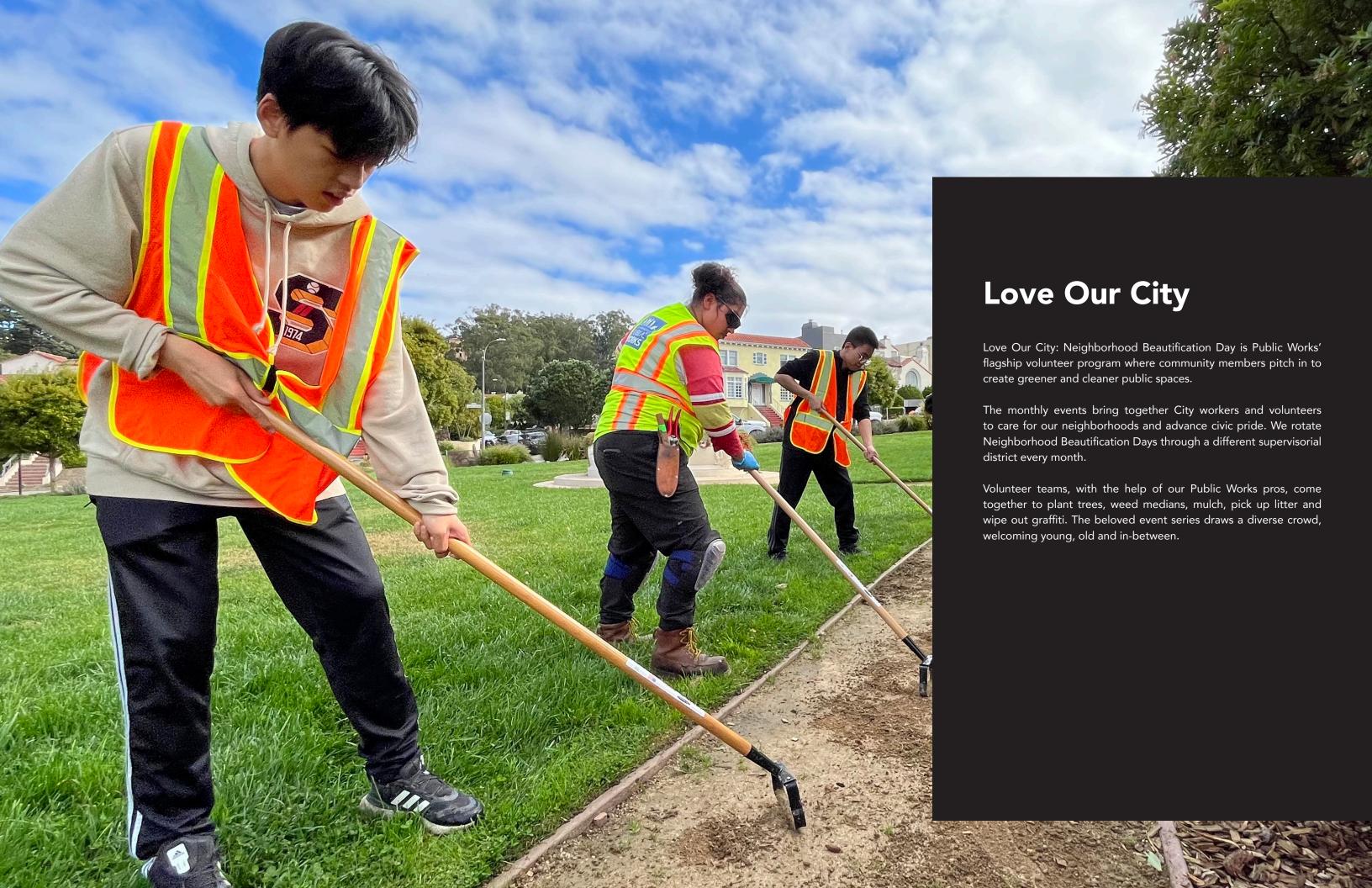









# Cleaning The City

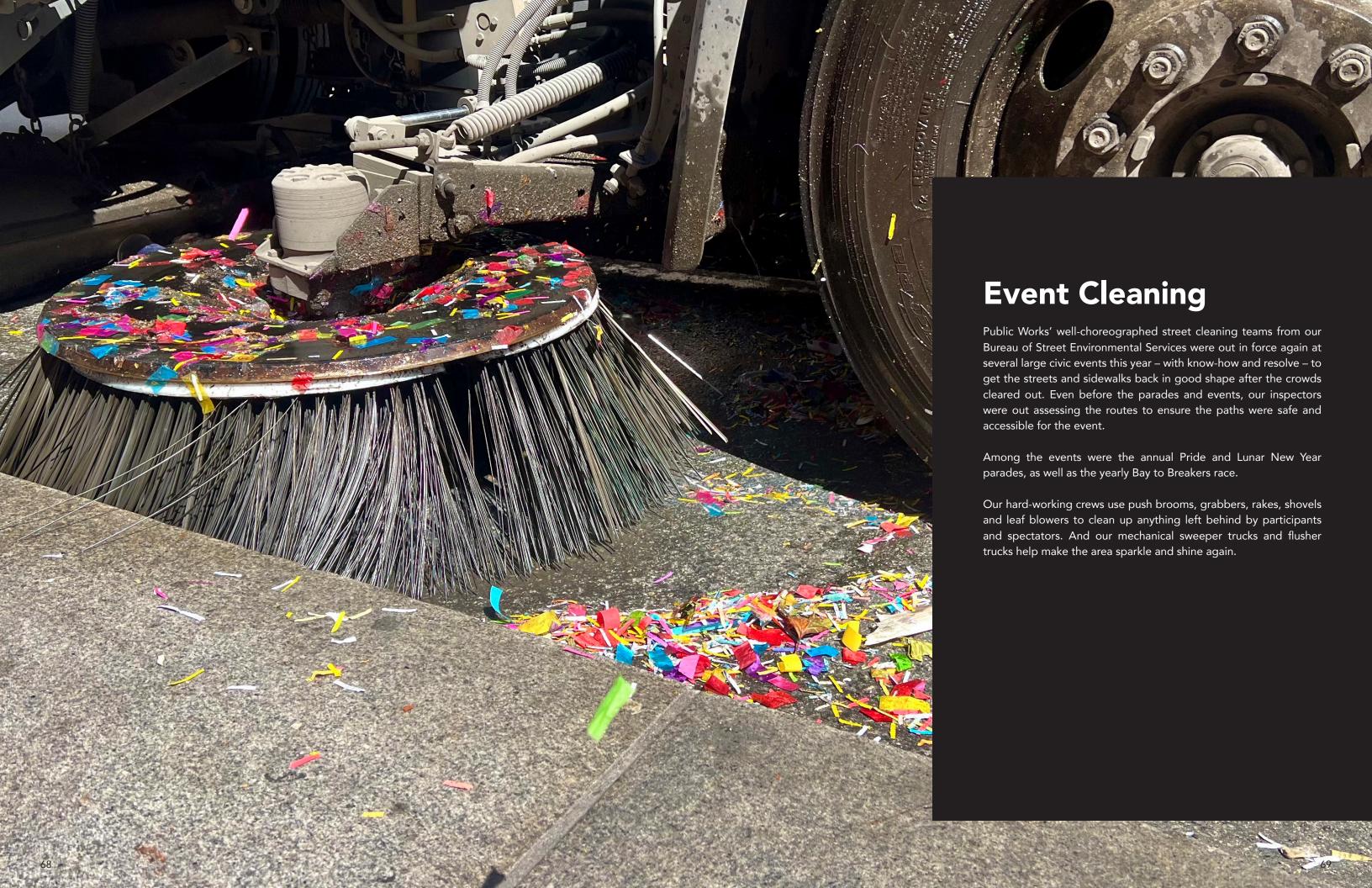

























#### The public toilets are in diverse locations, including Embarcadero Plaza, Civic Center Plaza, Twin Peaks, the 16th Street and 24th Street BART stations and the Castro.

As part of the partnership, Public Works made sure that the JCDecaux was chosen in a competitive bidding process to JCDecaux toilets come at no cost to the City. JCDecaux must pay for the full cost of the design, manufacturing, installation and daily maintenance of the public toilets and SmithGroup, a national design firm with a robust San Franin return the firm is granted the right to install 114 sidewalk advertising kiosks throughout downtown, the Financial District and popular tourist areas.

In addition, JCDecaux pays \$2.2 million a year for staffing at approximately 11 of the toilets as part of Public Works' Pit Stop program where an attendant is on hand to ensure the toilets are kept safe, clean and operational for their intended use.

After more than 20 years on the sidewalks, the old public toilets are ready to be retired: the mechanical systems are outdated, replacement parts difficult to procure and the Because the toilets and kiosks are intended to be used for materials degrade. Once the original agreement between the City and JCDecaux expired, a Request for Proposals was released to identify the next public toilet vendor.

manufacture San Francisco's new public toilets.

cisco office, was chosen as the winner of an invitation-only competition to redesign the public toilets and multi-function advertising kiosks.

The design of the new toilets and kiosks complements the contemporary and elegant designs of the BART portals on Market Street and the café kiosk at Civic Center Plaza at Larkin and Grove Streets. SmithGroup's design for the toilets and kiosks was reviewed and approved by the San Francisco Arts Commission and the City's Historic Preservation Commission.

at least 20 years, they need to be not only timeless in their design but also built and maintained to withstand decades of public use.







## Greening



We celebrated Arbor Day 2023 in March with lots of hard work, a burst of community pride, a bundle of fun and a strong commitment

Nearly 200 volunteers joined the Public Works Bureau of Urban Forestry team to plant 112 new street trees in the City's South of Market neighborhood. Among the tree species that took root: Raywood ash, London plane and Olea Majestic Beauty.

water runoff, reduce air pollution and provide wildlife habitat and cooling shade in the neighborhood. Plus, they will bring a much-welcomed splash of living beauty to the neighborhood, which has one of the lowest percentages of tree canopy coverage in the City.



Among the locations for the new Arbor Day trees: Fifth street, between Clementina and Bryant streets; Folsom and Harrison streets, between Fifth and 13th streets; Howard street, between 11th and 13th streets; and South Van Ness Avenue near 12th street.

The workday and celebration marked the 151st anniversary of Arbor Day. As caretaker of San Francisco's 125,000-plus street trees under the voter-approved StreetTreeSF program, Public Works is committed to growing the City's urban forest and ensuring it thrives.

In addition to planting trees with volunteers, we also hosted our Arbor Day Fair, a family-fun event organized by our Community Engagement and Bureau of Urban Forestry teams and held on the grounds of the Bessie Carmichael Elementary School.

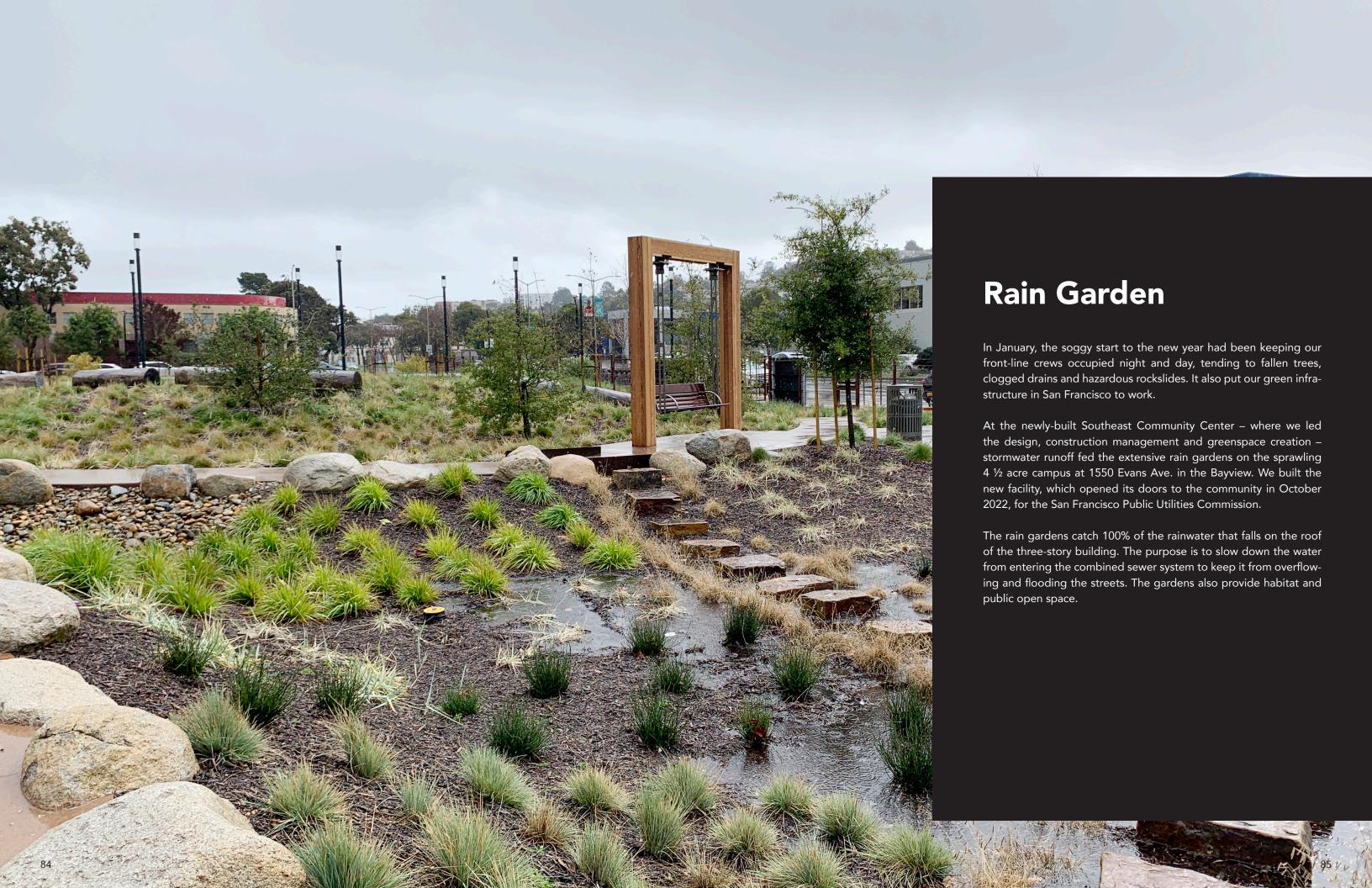
There, our carpenters set up shop where (mostly) kids, wielding hammers and nails, turned pieces of pre-cut wood into nifty Public Works-branded planter boxes. Once built, folks hit the next station, staffed by our landscape crews, and planted succulents and fragrant mint, rosemary and thyme plants.

Our partner City agency, SF Environment, also was on hand, offering a composting demonstration that included a large plastic bin full of wiggling earthworms. Folks who stopped by to take a look were invited to write a wish for the planet on a piece of biodegradable paper and toss it in the bin for the worms to eat.

The San Francisco Beekeepers Association offered tasty samples of its golden honey, harvested from hives in neighborhoods, including the Richmond, Presidio, Cole Valley, Golden Gate Park, the Sunset, Lake Merced and Bernal Heights. The beekeepers also educated passersby about the importance of the buzzing pollinators who help green the City.

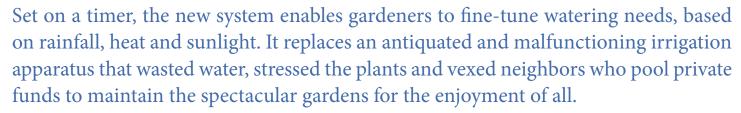
There was face-painting, crafts-making and hip-shaking music. Another highlight of the day was the sky-high bucket truck rides provided by our arborists.











Lush greenery, including showy pink and lavender hydrangeas, hardy boxwoods, fragrant roses, vigorous and bushy Matilija poppies and sturdy Sycamore trees, now benefits from the irrigation upgrades – not to mention residents and visitors from around the world who traverse the winding brick road and steep stairways flanking the street's resplendent flower beds.

The plants are happier because their leaves aren't splashed with water. The hydrangeas, for instance, which have suffered from drought stress, require deep-root watering — which the new system provides — to truly thrive.

In March, Public Works gardeners began assembling the sections of hose at the department's Operations Yard in the Bayview. They then transported the materials across town to Russian Hill.

Day by day, over five weeks, they toiled on hands and knees on the hillside, taking breaks to appreciate the sensational views.

Public Works paid for the project, with additional financial support from the San Francisco Public Utilities Commission, which runs the City's water system.

The construction of Lombard Street, with its hairpin turns, dates to the 1920s. Up to 17,000 visitors a day come to the landmark location with its panoramic views.

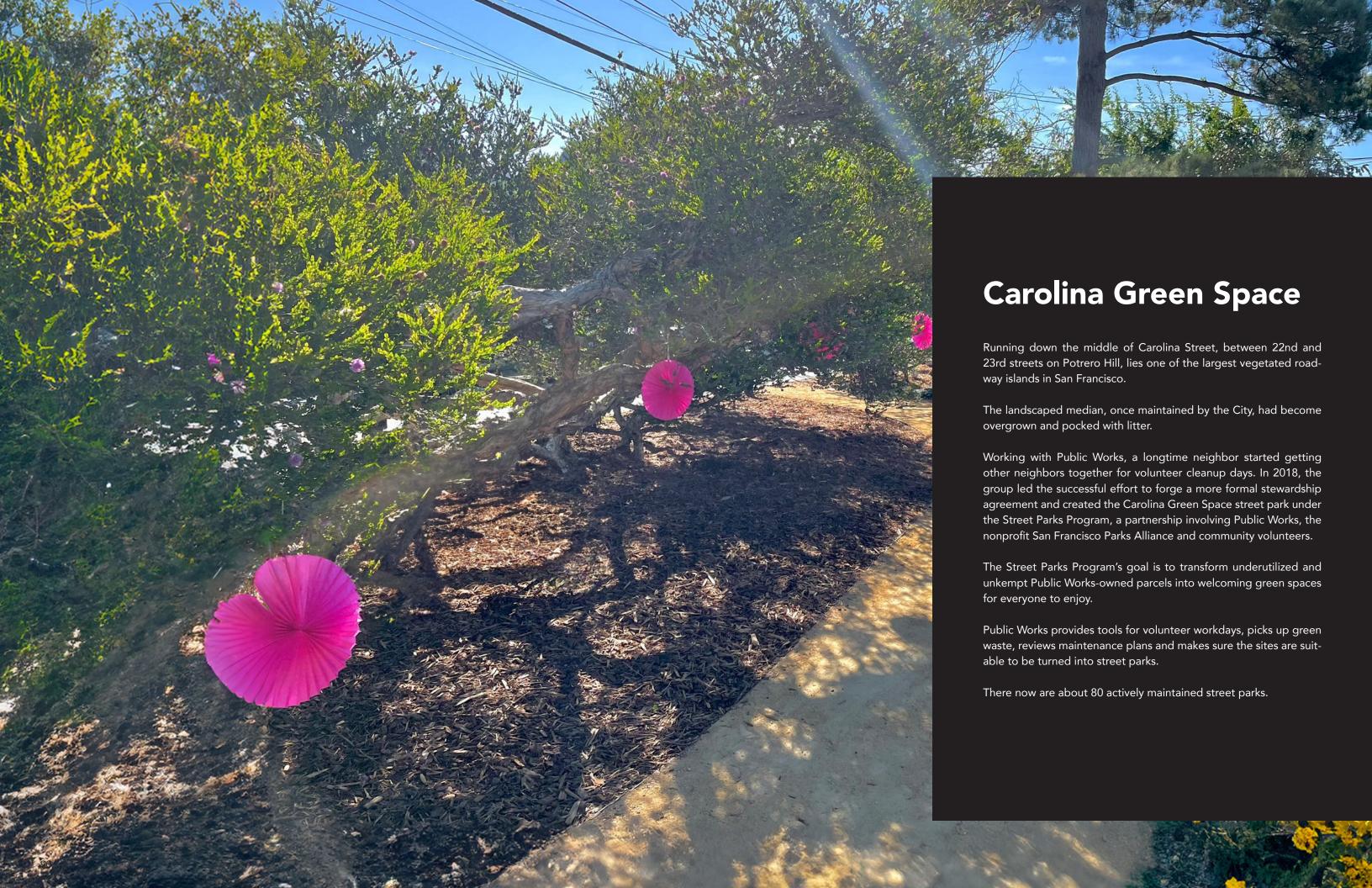
The Public Works team took on the project with pride, skill and moxie. Passersby in late March and early April witnessed the intricate irrigation installation process as gardeners fastened twisting rubber hoses up and down the curving flower beds.

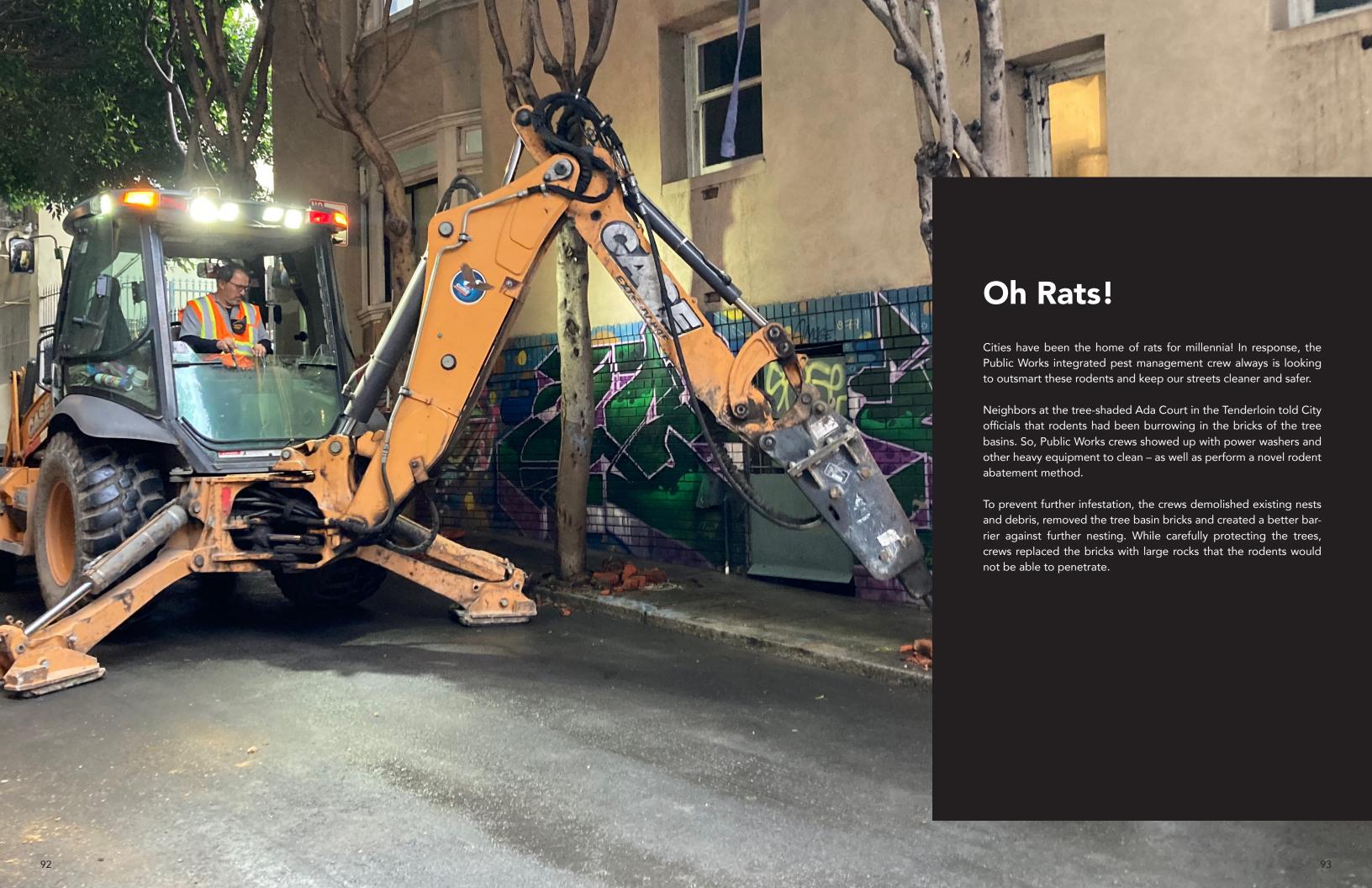






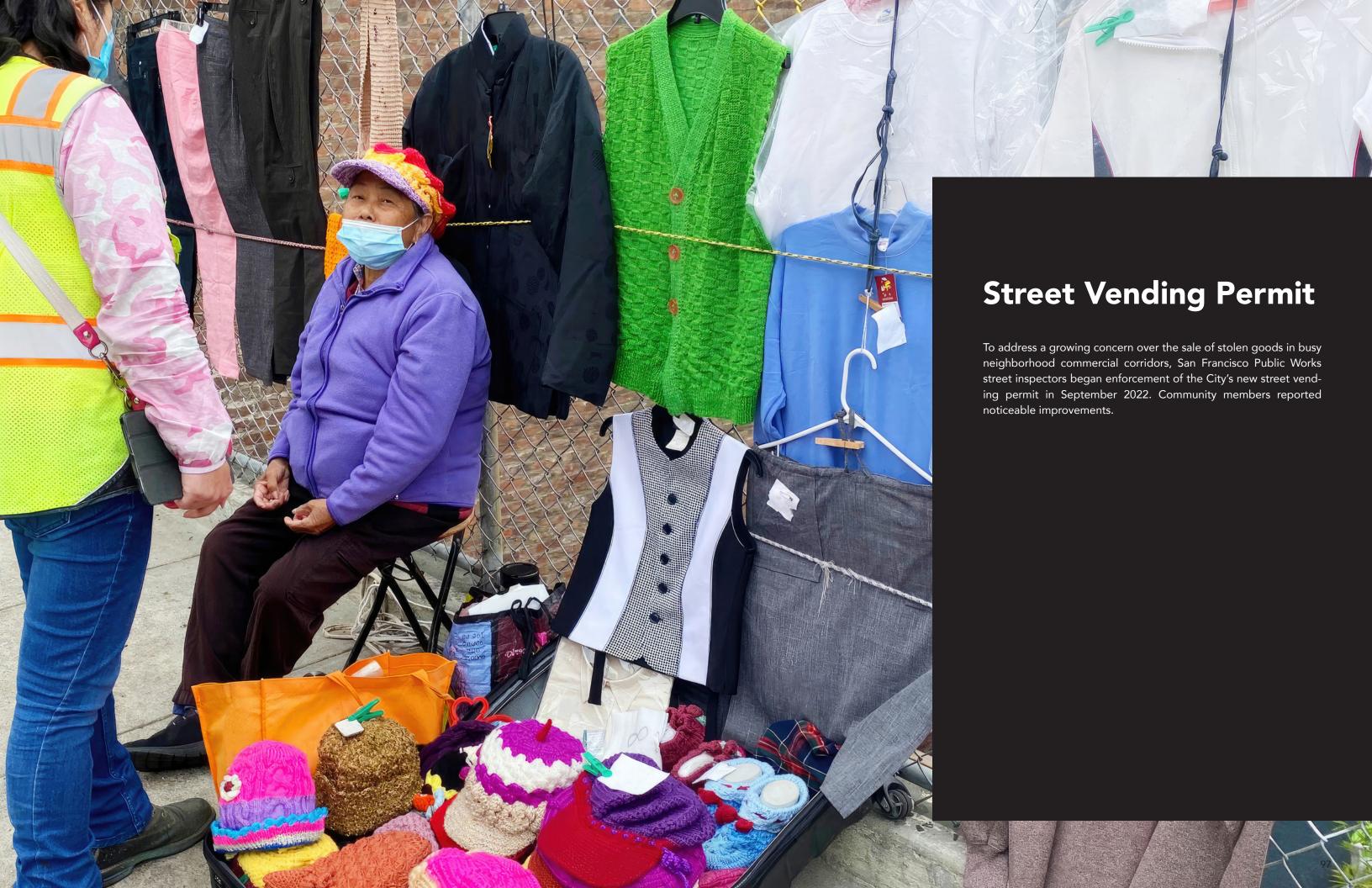









# Public Health & Safety





The goal of the permit program: create a legal path for legitimate vendors to sell their wares and bring order to what at-times has been a chaotic scene in some neighborhoods that had been overwhelmed with blocked sidewalks and the unfettered sale of stolen goods.

The Public Works Bureau of Street-use and Mapping's commercial permits team helped develop the new program, and our street inspectors have been taking the lead on outreach and enforcement.

The legislated program, approved by the Board of Supervisors and signed into law by Mayor London Breed, allows Public Works to issue Notices of Violation, which can result in fines of up to \$1,000.

sold by peddlers without permits. The enforcement operation has not made the sale of stolen goods disappear completely, but the more regular presence of Public Works vide backup, if needed.

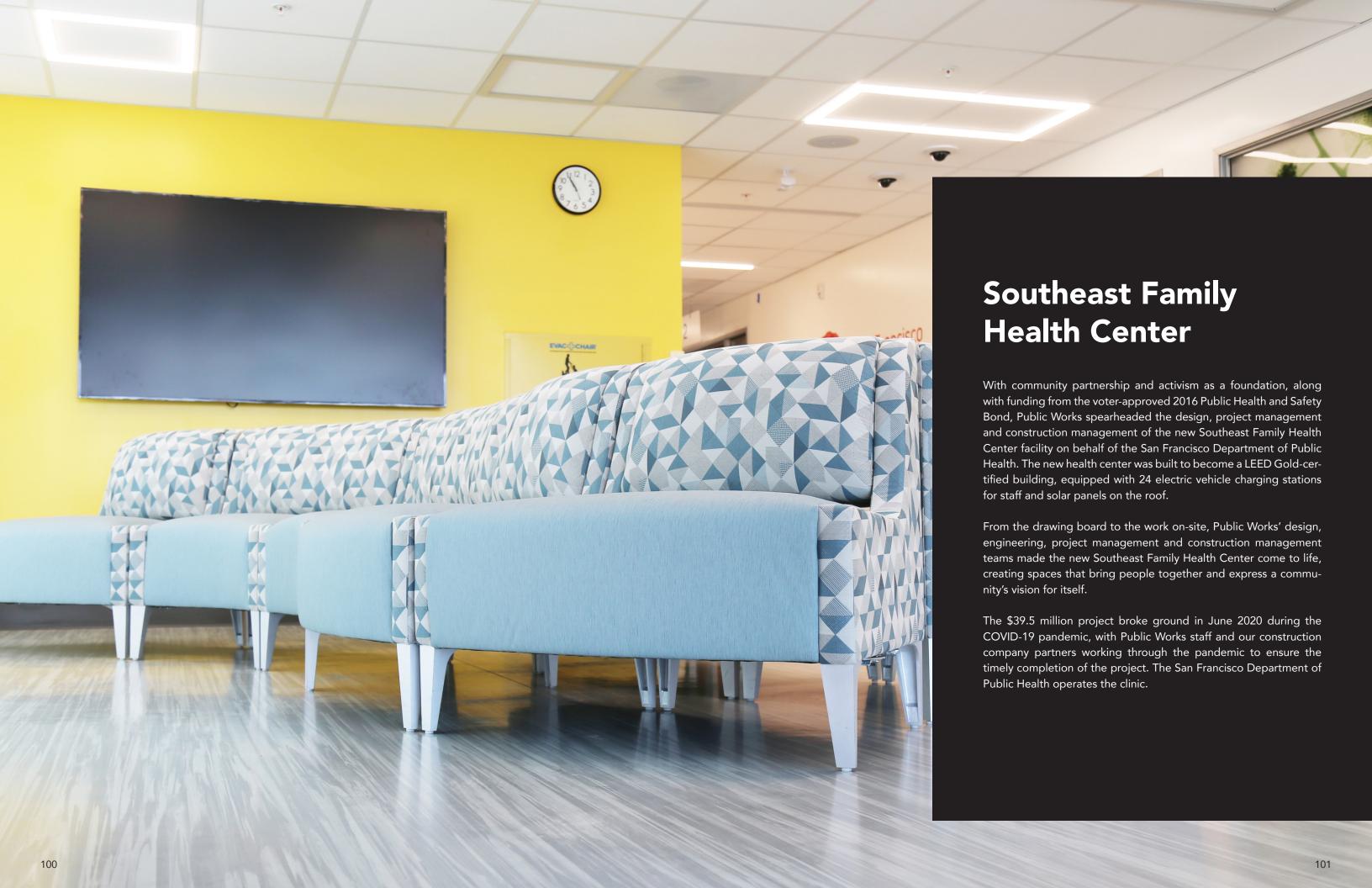
inspectors has played a role in reducing the illegal activity and improved neighborhood conditions.

Without items blocking the path of travel, access to BART stations, Muni stops and shops and restaurants in the areas where unregulated sidewalk sales ran rampant became easier.

Public Works street inspectors have been on the ground seven days a week, primarily concentrating on three areas: The enforcement team also can confiscate goods being Mission Street around the 24th Street BART Station and up to 16th Street; UN Plaza in the Mid-Market area and Stockton Street in Chinatown. Police are on hand to pro-









At two stories tall, the building includes 21 patient rooms, a laboratory, space for podiatry and optometry exams and a large multipurpose room. Crucially, the facility provides X-ray services to patients. With a robust offering of resources and expanded capacity, the facility helps keep Bayview-Hunters Point residents healthy, providing quality care for families and individuals and delivering services to where people live.

Dating back to the 1960s, Bayview-Hunters Point activists rallied to participate in new federal programs, intent on improving the health and welfare of their community. Those efforts led to federal funding to develop outpatient services and eventually build the original Southeast Health Center, near the corner of Keith Street and Bancroft Avenue.

The original health center - located next to the new clinic still functions as a healthcare hub, especially for the most vulnerable community members, but an upgrade was needed to serve the community more holistically and keep up with demand.

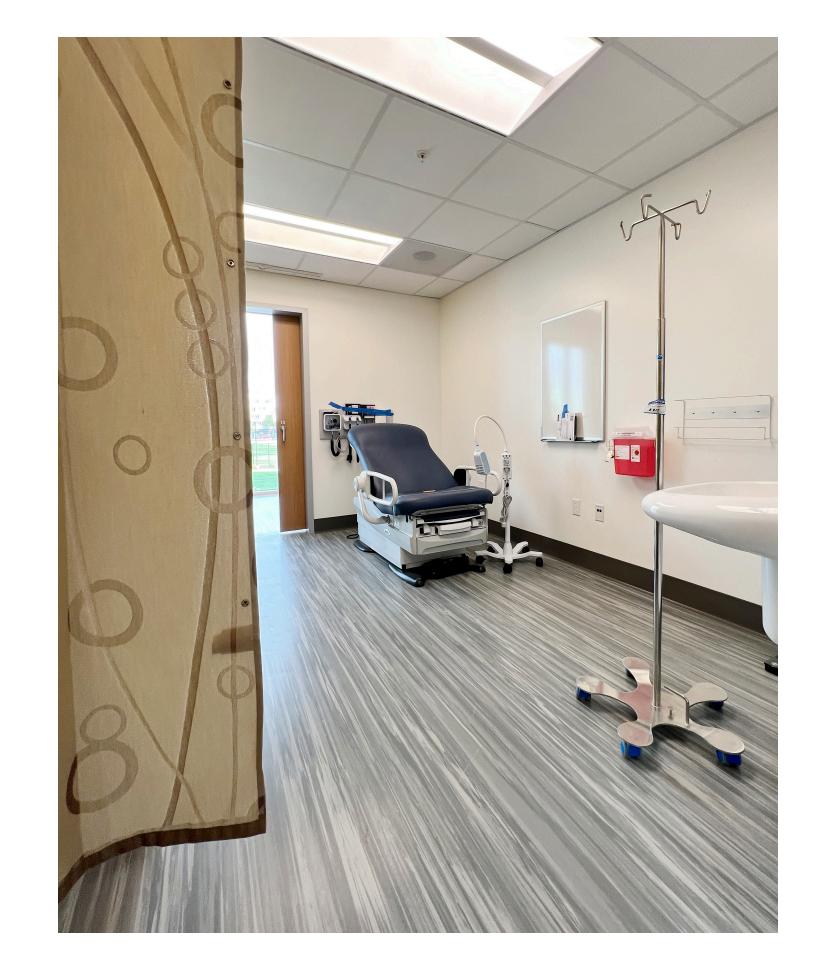
The new 22,000-square-foot neighborhood clinic – the culmination of decades of community activism and the start of a new chapter in community-focused healthcare for the historically under-resourced neighborhood - prioritizes The building is filled with artwork representative of the natural light and visual connection to the street and the community. The clinic's glass façade is meant to be welcom-

ing and evoke a sense that the building is always open and available to the community. Its roof-mounted solar panels, meanwhile, help the facility achieve reduced emissions, at times even producing excess power that can be delivered back to the grid.

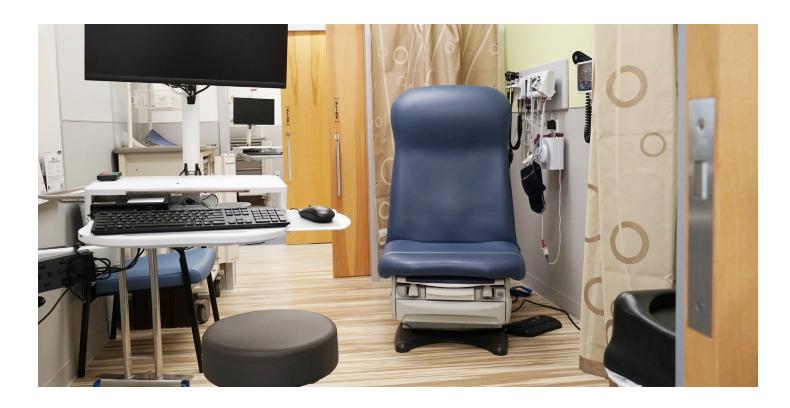
The clinic's steel frame is designed per modern building codes for earthquake safety, ensuring that it is built to last and provides a high level of life safety for occupants during a major earthquake.

More than 40 contractors collaborated on the project and much of the labor was performed by local residents. The main contractor on the project was CLW Builders Inc., a certified Local Business Enterprise.

community, thanks to the City's 2%-for-art program and a collaboration with the San Francisco Arts Commission.







The Castro-Mission Health Center renovation project primarily was funded by the Public Health and Safety Bond, passed by San Francisco voters in 2016. The \$350 million bond supports essential seismic and service delivery improvements to aging facilities that San Francisco relies on to protect the health and safety of residents, neighborhoods and businesses. The bond also funded capital improvements to the Maxine Hall and Southeast Family health centers, as well as clinic facilities at Zuckerberg San Francisco General Hospital.

Improvements to the clinic included a new HVAC system and electrical switchgear, updated staff facilities, a dozen new exam rooms, four new consultation rooms, a new lab and waiting room, as well as upgrades to existing spaces. The exterior renovations included low-maintenance landscaping surrounding the facility.

The clinic, operated by the San Francisco Department of Public Health and formerly known as Health Center 1, traces its roots back to the mid-1960s when it was established as the City's first public health center.

It played an integral role early in the HIV/AIDS epidemic and care provider in the City's primary care network.

The Dimensions Clinic at the Castro-Mission Health Center, meanwhile, serves low-income or homeless LGBTQI+ youth - from 12 to 25 years old - by offering a variety of free or low-cost health services, including hormone replacement therapy, behavioral health and substance-use counseling, in addition to primary and urgent care.

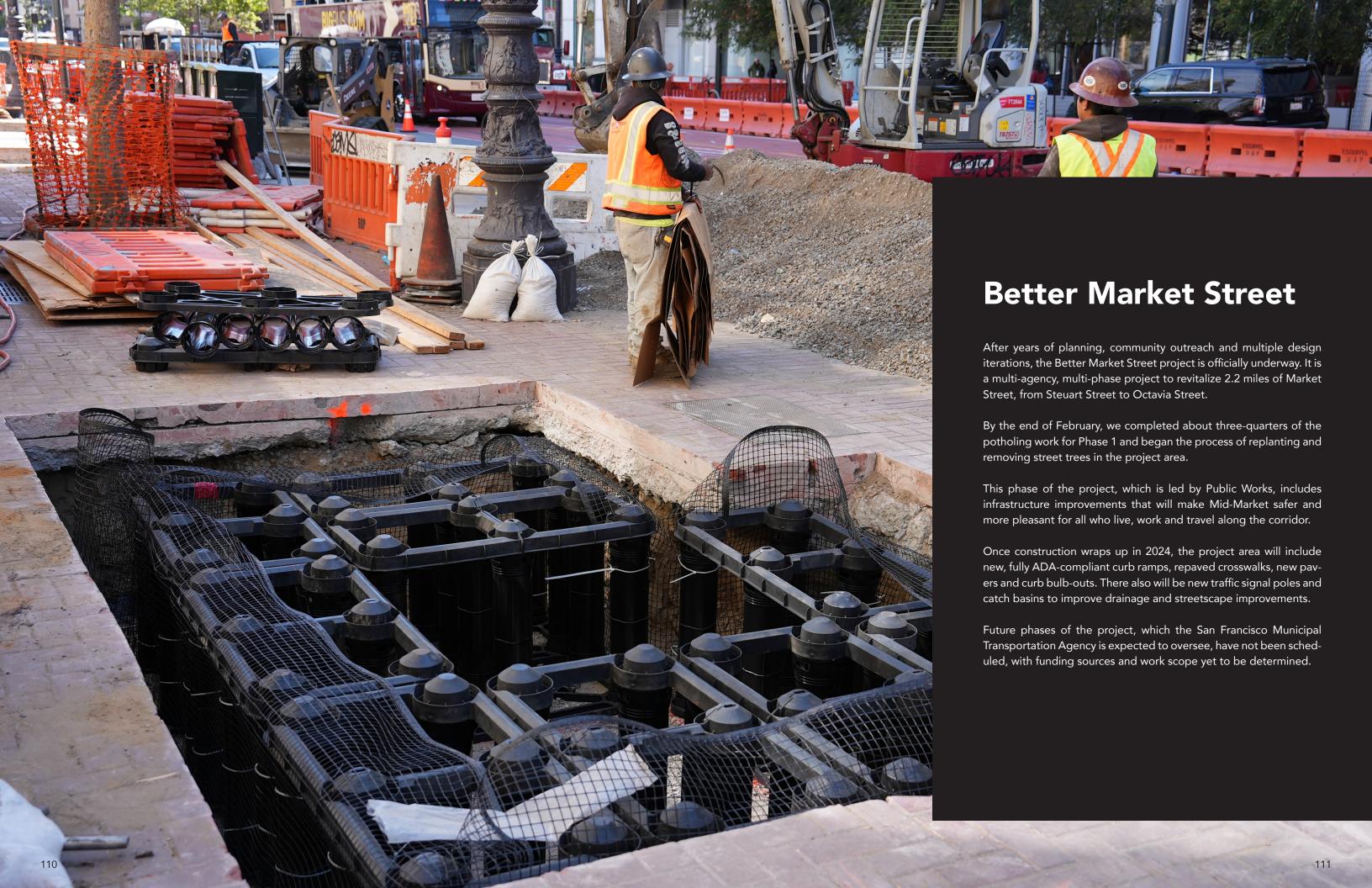
One of the first clinics of its kind in the country, the Castro-Mission Health Center's Dimensions Clinic has been providing respectful gender- and sexuality-affirming healthcare services since 1998.

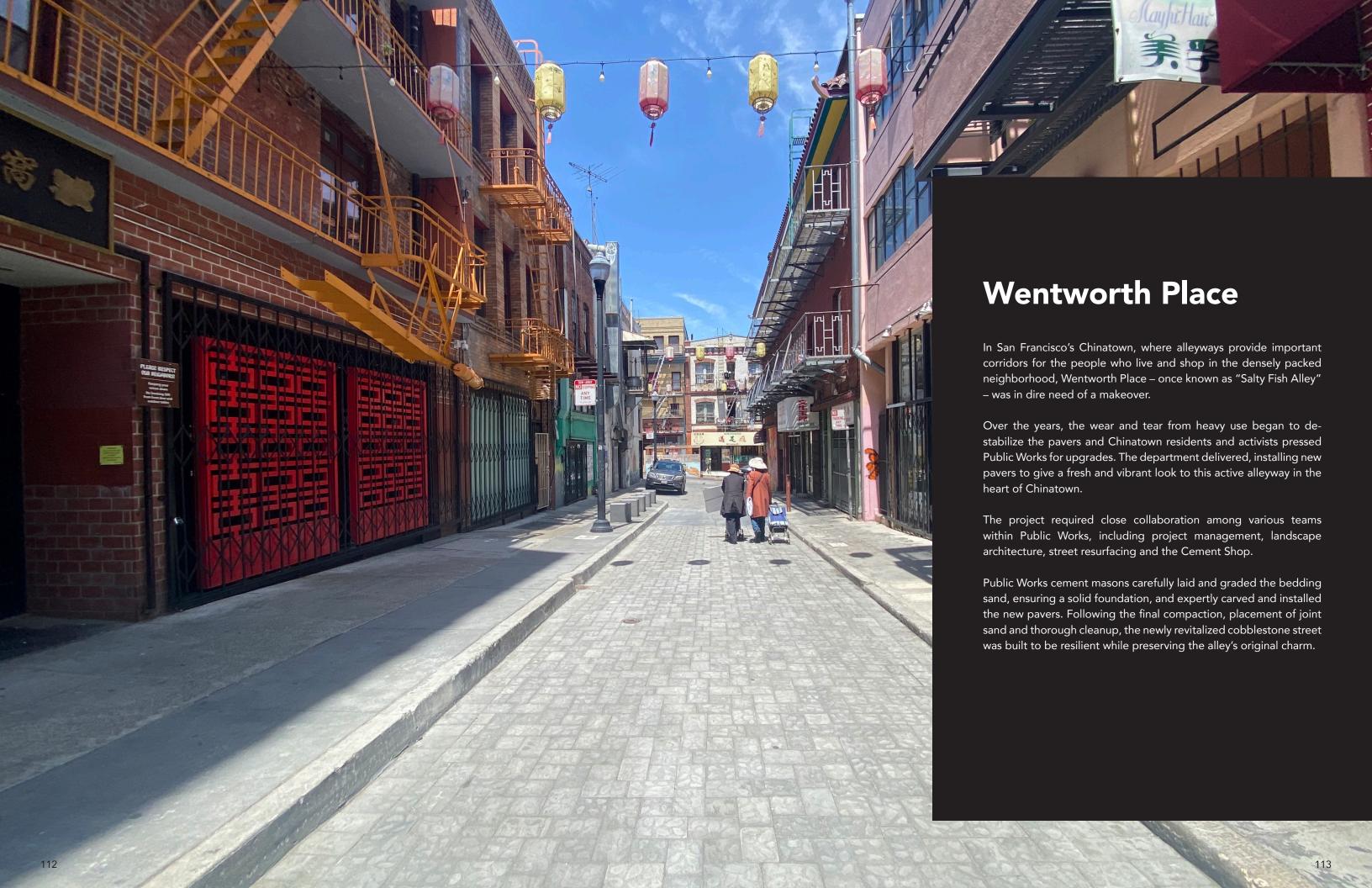
Roughly half the patients at the Castro-Mission Health Cenand continues to serve as the third-largest HIV treatment ter come from LGBTQI+ communities. All told the health center serves more than 3,900 patients a year on average.





### Streetscapes & Public Spaces











## Design



#### **Southeast Community Center**

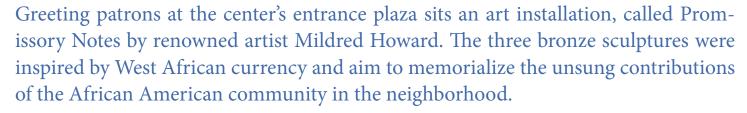
A team of Public Works architects, landscape architects, engineers and construction managers led the design, construction and green-space creation of the new Southeast Community Center, built from the ground up for the San Francisco Public Utilities Commission and completed in 2022.

The new 45,000-square-foot center, located on a sprawling 4  $\frac{1}{2}$  acre campus at 1550 Evans Ave., aims to be a gathering spot for people of all ages, a homebase for local nonprofits and a support system for families with its low-cost daycare, picnic areas and play spaces for children.

The center incorporates warm building materials, such as wood and brick, to make visitors feel at home. The lobby is intended to feel both intimate and welcoming, able to accommodate groups of various sizes. A terraced outdoor event space flanks the 5,000-square-foot Alex Pitcher pavilion – the spacious community room named in honor of the longtime civil rights activist.

Generous swaths of interior walls were reserved for public art: two three-dimensional photo-collage murals that commemorate the community activists who fought for the original Southeast Community Center and a large, scrapbook-like mural featuring images and cultural symbols of the Bayview–Hunters Point neighborhood.





The three-story center includes a café on the ground floor with a grand stairway leading to an open space where visitors can hang out and socialize, work on their laptops, read a book or just people-watch. Also on the ground floor: administrative offices for the center itself and a daycare Among the project's more unique features: Stormwater center with access to the outdoors.

The second floor features multipurpose rooms and support spaces. Movable walls allow for the rooms to be subdivided or turned into one big space. The third floor includes offices for nonprofit and community organizations.


A LEED Gold-certified, all-electric facility, the center has solar panels on the roof, uses high-performance glass to stabilize the internal temperature and features motion-sensor activated lighting inside and outside the building to save energy.

Sunshades in the form of slats around the building help keep it cool and the parking lot includes nine electric vehicle charging stations.

runoff from the roof is brought down through the building and runs in trench drains across the site and finally ends up as a rainy season wetland at the south end of the property.

The ground-floor daycare has classrooms with doors directly to the outdoors so the teachers can oversee indoor and outdoor activities at the same time.

Both the new community center and the original Southeast Community Facility – which is located less than a mile away and would have required major repairs to stay open - are rooted in community activism and civic participation.

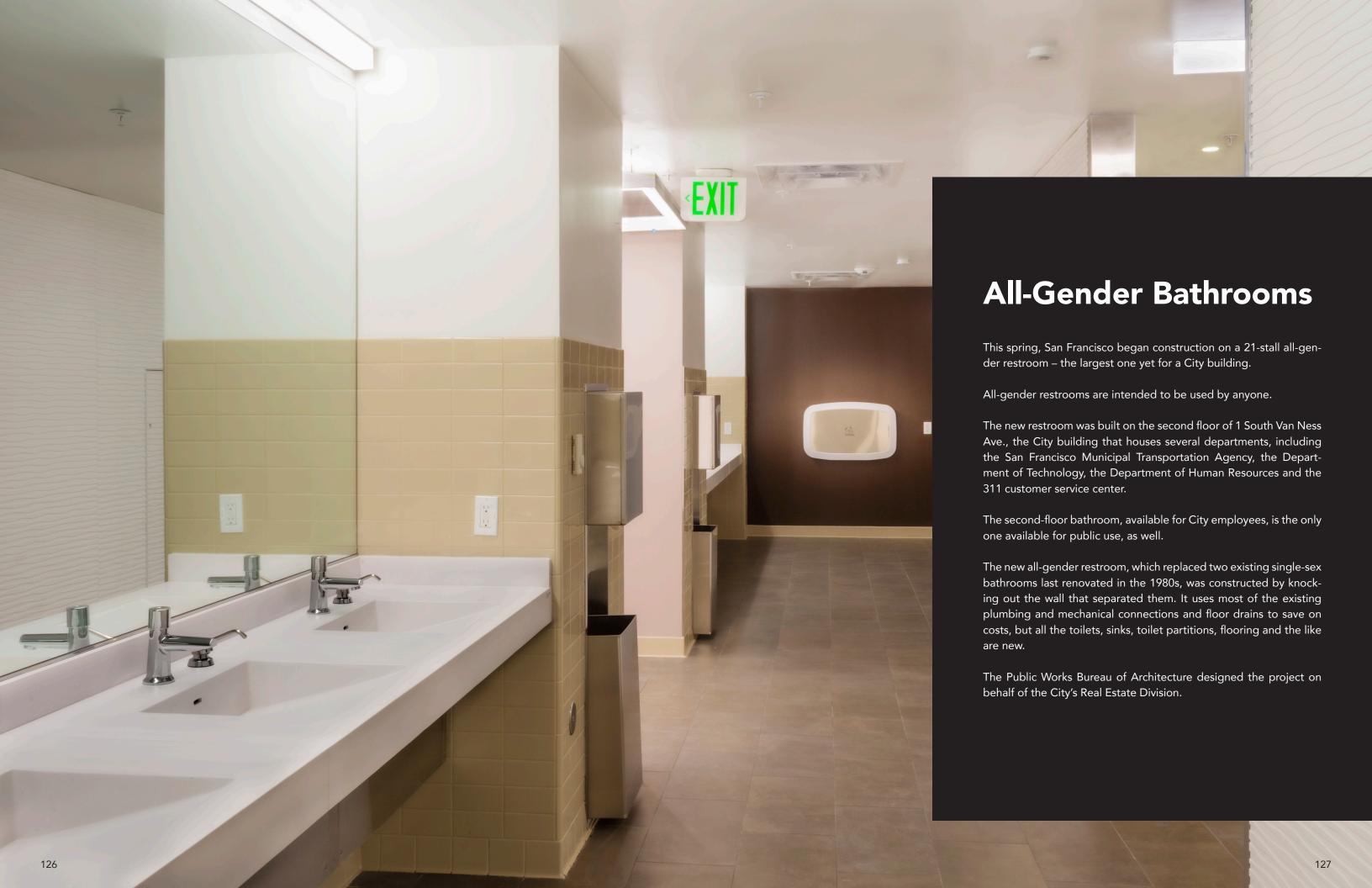














#### **Poem**

Emerging from Lone Mountain springs
Hayes Creek lies hidden beneath your feet
Winter rains revealed the wellspring below
Once wide and braided more like a river
Now covered and quieted
Beneath Civic Center it still flows

Those 36 words, woven together as a poem in six stanzas, can be found engraved into the curbs of bio-retention planters that the City installed as a green infrastructure component of the Van Ness Transit Improvement Project. Designed to capture and manage stormwater to reduce flooding on the street, the planters also serve to beautify the busy Civic Center neighborhood corridor near City Hall.

Koa Pickering, a Public Works landscape architect who worked on this stormwater project, wrote the poem as an interpretive element that reflects the natural environment of what once was and what still lies beneath the paved urban fabric.

It may be subtle and people may walk by and not take notice, but it may also spark curiosity and get people to start to think a little more deeply about urban development and the amazing natural landscapes and waterways in our ecosystem.

Produced by the Office of Communications and Public Affairs sfpublicworks.org



sfpublicworks.org